
3334 Richton St, Detroit, MI 48206-1043

APN: 12003767. / County: Wayne 10/21/2024



Subject Property

3334 Richton St, Detroit, MI 48206-1043

Owner Name: MARK RAULS

36310 PARK PLACE DR, STERLING HEIGHTS, MI 48310-Mailing Address:

4217

Owner Status: Owner Occupied

Length of Ownership: 147

Current Occupancy: Owner Occupied

Property Type:	Duplex (2 units, any o	combination)		Status:	Off Market
Beds: null	Baths: 2.5	Heating: Forced air unit		Distressed:	No
Total Rooms:		Cooling:		Short Sale:	No
SqFt:	2,702	Floor Coverings:		HOA/COA:	Yes
Lot Size/Acres:	4,356			Total Assd Val:	\$33,600
Year Built/Eff:	1926			Land Assd Val:	
Parking Type:				Imp Assd Val:	
Pool:				Assd Year:	2024

Current Listing Status

Listing Status:

Listing Date:

Listing Price:

DOM:

Price Change Date:

Price Change Amount:

Price Change %:

Public Record Sales

7/25/2012 Last Sale Date:

Last Sale Price: \$1,792

Last Purchase Method: Cash

Prior Sale Date:

Prior Sale Price:

Prior Purchase Method:

MLS Sales

Last Sale Date:

Last Sale Price:

Last Listing Date:

Last DOM:

Prior Sale Date:

Prior Sale Price:

Prior Listing Date:

Prior DOM:

Search Criteria

Data Set Public Record & MLS Sale Date >= 10/21/2023 **Square Feet** 2,162 - 3,242

Distance 1 Miles Status SOLD

APN: 12003767. / County: Wayne

Sale Price \$1,792 \$0 \$264,900 \$78,366 SqFt 2,702 2,175 3,209 2,615 Price/SqFt \$0.66 \$0 \$101.77 \$29.75 Bedrooms - 1 6 3 Baths 2 1 4 2 Lot Size/Acres 4,356/0.1 3,049/0 6,534/0.15 4,432/0.1 Year Built 1926 1922 1948 1928 Distance from Subject - 0.03 0.62 0.356	Sold Comps	Subject	Low	High	Average
Price/SqFt \$0.66 \$0 \$101.77 \$29.75 Bedrooms - 1 6 3 Baths 2 1 4 2 Lot Size/Acres 4,356/0.1 3,049/0 6,534/0.15 4,432/0.1 Year Built 1926 1922 1948 1928	Sale Price	\$1,792	\$0	\$264,900	\$78,366
Bedrooms - 1 6 3 Baths 2 1 4 2 Lot Size/Acres 4,356/0.1 3,049/0 6,534/0.15 4,432/0.1 Year Built 1926 1922 1948 1928	SqFt	2,702	2,175	3,209	2,615
Baths 2 1 4 2 Lot Size/Acres 4,356/0.1 3,049/0 6,534/0.15 4,432/0.1 Year Built 1926 1922 1948 1928	Price/SqFt	\$0.66	\$0	\$101.77	\$29.75
Lot Size/Acres 4,356/0.1 3,049/0 6,534/0.15 4,432/0.1 Year Built 1926 1922 1948 1928	Bedrooms	-	1	6	3
Year Built 1926 1922 1948 1928	Baths	2	1	4	2
	Lot Size/Acres	4,356/0.1	3,049/0	6,534/0.15	4,432/0.1
Distance from Subject - 0.03 0.62 0.356	Year Built	1926	1922	1948	1928
	Distance from Subject	-	0.03	0.62	0.356

On Market Comps	Subject	Low	High	Average

Failed Comps	Subject	Low	High	Average

Subject Property

Sold Comps

Active Comps

Failed Comps

APN: 12003767. / County: Wayne

	Source	Address	Status	Date	Amount	SqFt	PPSqFt.	Beds	Bath	Year Built	Distance
1	Public Record	3315 Cortland St	Sold	3/21/2024	\$34,000	2,750	\$12.36		2.5	1924	0.03 mi
3	MLS	3273 Cortland St	Sold	11/2023	\$45,910	2,700	\$17		2	1924	0.07 mi
9	Public Record	3250 Richton St	Sold	11/22/2023	\$10,000	2,600	\$3.85		2.5	1926	0.08 mi
D)	Public Record	3222 Richton St	Sold	9/03/2024	\$189,000	2,750	\$68.73		2.5	1926	0.11 mi
3	Public Record	3209 Sturtevant St	Sold	11/03/2023	\$5,000	2,750	\$1.82		2.5	1926	0.15 mi
3	Public Record	3351 Fullerton St	Sold	7/19/2024	\$25,000	2,700	\$9.26		2	1926	0.15 mi
G	Public Record	3273 Fullerton St	Sold	5/17/2024	\$89,900	2,600	\$34.58		3	1925	0.16 mi
D	Public Record	3030 Cortland St	Sold	10/27/2023	\$165,000	2,726	\$60.53		2	1925	0.17 mi
	Public Record	3287 Elmhurst St	Sold	7/16/2024	\$28,000	2,850	\$9.82		2.5	1926	0.17 mi
J	Public Record	3314 Fullerton St	Sold	8/20/2024	\$10,689	2,750	\$3.89		3.5	1926	0.19 mi
<	Public Record	3017 Sturtevant St	Sold	2/05/2024	\$10,000	2,618	\$3.82		2.5	1924	0.20 mi
9	Public Record	3800 Sturtevant St	Sold	4/11/2024	\$40,000	2,267	\$17.64		2.5	1927	0.20 mi
И	Public Record	2986 Richton St	Sold	4/26/2024	\$93,000	2,600	\$35.77		2	1927	0.20 mi
1	Public Record	3282 Tuxedo St	Sold	5/08/2024	\$25,000	2,756	\$9.07		2.5	1927	0.20 mi
)	Public Record	3833 Sturtevant St	Sold	12/19/2023	\$85,000	2,337	\$36.37		2	1935	0.21 mi
2	Public Record	3224 Fullerton St	Sold	11/13/2023	\$60,000	2,900	\$20.69		2	1925	0.21 mi
2	MLS	2980 Cortland St	Sold	09/2024	\$80,000	2,750	\$29.09		2	1925	0.22 mi
₹	Public Record	3035 Elmhurst St	Sold	12/29/2023	\$95,000	2,640	\$35.98		2	1926	0.23 mi
3	Public Record	4000 Cortland St	Sold	11/03/2023	\$90,000	2,566	\$35.07	4	3	1940	0.23 mi
	Public Record	3017 Fullerton St	Sold	3/19/2024	\$123,000	2,800	\$43.93		2	1926	0.23 mi
D	MLS	2995 Elmhurst St	Sold	01/2024	\$22,000	2,750	\$8	1	1	1926	0.25 mi
V	Public Record	3209 Tuxedo St	Sold	1/11/2024	\$65,000	2,746	\$23.67		2.5	1924	0.26 mi
V	Public Record	2925 Cortland St	Sold	6/13/2024	\$64,000	2,700	\$23.7		2	1925	0.26 mi
X	Public Record	2939 Sturtevant St	Sold	2/05/2024	\$240,000	2,800	\$85.71		2.5	1924	0.26 mi
7	MLS	4037 Sturtevant St	Sold	04/2024		2,900		3	1	1938	0.26 mi
2	MLS	2952 Sturtevant St	Sold	05/2024	\$40,000	2,650	\$15.09		2.5	1924	0.27 mi



3334 Richton St, Detroit, MI 48206-1043 (Duplex (2 units, any combination))

APN: 12003767.

Beds: Baths: 2.5 Last Sale Date: 7/25/2012 Year Built/Eff: Last Sale Price: SqFt: 2,702 1926/1926 \$1,792 Lot Size/Acres: 4,356/0.1 Est. Value: \$94,000





Baths: Last Sale Date: Beds: 2.5 7/25/2012 Last Sale Price: SqFt: 2,702 Year Built/Eff: 1926/1926 \$1,792 Lot Size/Acres: 4,356/0.1 Est. Value: \$94,000





Last Sale Date: Beds: Baths: 2.5 7/25/2012 Last Sale Price: SqFt: 2,702 Year Built/Eff: 1926/1926 \$1,792 Lot Size/Acres: 4,356/0.1 Est. Value: \$94,000





Last Sale Date: Beds: Baths: 2.5 7/25/2012 Last Sale Price: SqFt: 2,702 Year Built/Eff: 1926/1926 \$1,792 Lot Size/Acres: 4,356/0.1 Est. Value: \$94,000





Last Sale Date: Beds: Baths: 2.5 7/25/2012 Last Sale Price: SqFt: 2,702 Year Built/Eff: 1926/1926 \$1,792 Lot Size/Acres: 4,356/0.1 Est. Value: \$94,000





Last Sale Date: Beds: Baths: 2.5 7/25/2012 Last Sale Price: SqFt: 2,702 Year Built/Eff: 1926/1926 \$1,792 Lot Size/Acres: 4,356/0.1 Est. Value: \$94,000





Baths: Last Sale Date: Beds: 2.5 7/25/2012 Last Sale Price: SqFt: 2,702 Year Built/Eff: 1926/1926 \$1,792 Lot Size/Acres: 4,356/0.1 Est. Value: \$94,000



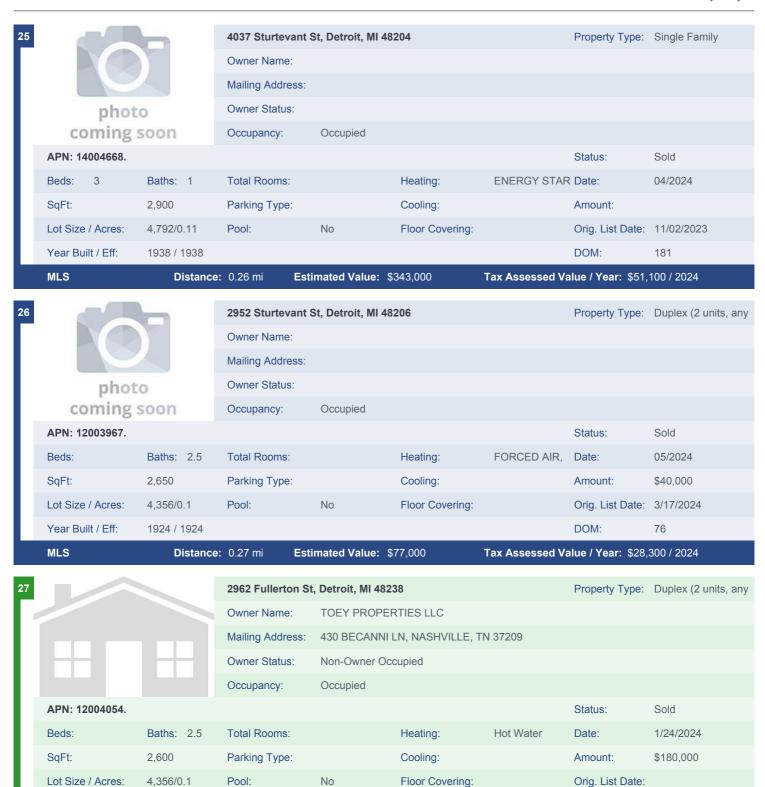


Baths: Last Sale Date: Beds: 2.5 7/25/2012 Last Sale Price: SqFt: 2,702 Year Built/Eff: 1926/1926 \$1,792 Lot Size/Acres: 4,356/0.1 Est. Value: \$94,000





Last Sale Date: Beds: Baths: 2.5 7/25/2012 Last Sale Price: SqFt: 2,702 Year Built/Eff: 1926/1926 \$1,792 Lot Size/Acres: 4,356/0.1 Est. Value: \$94,000





Year Built / Eff: **Public Record**

> 3334 Richton St, Detroit, MI 48206-1043 (Duplex (2 units, any combination)) APN: 12003767.

Estimated Value: \$82,000

Baths: Last Sale Date: 7/25/2012 Beds: 2.5 Last Sale Price: SqFt: 2,702 Year Built/Eff: 1926/1926 \$1,792 Lot Size/Acres: 4,356/0.1 Est. Value: \$94,000

1927 / 1927

Distance: 0.29 mi

Page:

DOM:

Tax Assessed Value / Year: \$27,800 / 2024





Baths: Last Sale Date: 7/25/2012 Beds: 2.5 Last Sale Price: SqFt: 2,702 Year Built/Eff: 1926/1926 \$1,792 Lot Size/Acres: 4,356/0.1 Est. Value: \$94,000





Last Sale Date: Beds: Baths: 2.5 7/25/2012 Last Sale Price: SqFt: 2,702 Year Built/Eff: 1926/1926 \$1,792 Lot Size/Acres: 4,356/0.1 Est. Value: \$94,000





Last Sale Date: Beds: Baths: 2.5 7/25/2012 Last Sale Price: SqFt: 2,702 Year Built/Eff: 1926/1926 \$1,792 Lot Size/Acres: 4,356/0.1 Est. Value: \$94,000





Last Sale Date: Beds: Baths: 2.5 7/25/2012 Last Sale Price: SqFt: 2,702 Year Built/Eff: 1926/1926 \$1,792 Lot Size/Acres: 4,356/0.1 Est. Value: \$94,000





Beds: Baths: Last Sale Date: 7/25/2012 2.5 SqFt: Last Sale Price: 2,702 Year Built/Eff: 1926/1926 \$1,792 Lot Size/Acres: 4,356/0.1 Est. Value: \$94,000

			4095 Glendale St	, Detroit, MI 482	38		Property Type:	Single Family
			Owner Name:	JUSTIN KINDF	RED			
			Mailing Address:	18087 WOODI	NGHAM DR, DETR	OIT, MI 48221		
			Owner Status:	Owner Occupie	ed			
			Occupancy:	Occupied				
A	APN: 27061944.						Status:	Sold
E	Beds:	Baths: 2.5	Total Rooms:		Heating:	Forced air unit	Date:	2/26/2024
5	SqFt:	2,642	Parking Type:		Cooling:		Amount:	\$255,000
L	_ot Size / Acres:	0	Pool:	No	Floor Covering:		Orig. List Date:	
١	Year Built / Eff:	1948 / 1948					DOM:	
F	Public Record	Distance:	0.41 mi Esti	mated Value: \$	5246,000	Tax Assessed Va	alue / Year: \$82,	700 / 2024
			2639 Monterey St	, Detroit, MI 482	206		Property Type:	Duplex (2 units, a
			Owner Name:	LAKEVIEW LO	AN SERVICING LL	С		
			Mailing Address:	8950 CYPRES	S WATERS BLVD,	DALLAS, TX 7506	33	
			Owner Status:	Non-Owner Oc	cupied			
			Occupancy:	Occupied				
1	APN: 10003403.						Status:	Sold
E	Beds: 3	Baths: 2	Total Rooms:		Heating:	FORCED AIR	Date:	8/15/2024
5	SqFt:	2,200	Parking Type:		Cooling:	CENTRAL,	Amount:	\$150,150
L	_ot Size / Acres:	4,356/0.1	Pool:	No	Floor Covering:		Orig. List Date:	
Υ	Year Built / Eff:	1922 / 1922					DOM:	
F	Public Record	Distance	0.41 mi Esti	mated Value: \$	3132,000	Tax Assessed Va	alue / Year: \$28,	200 / 2024
			3840 W Buena Vi	sta St. Detroit M	/II 48238		Property Type:	Duplex (2 units, a
			Owner Name:	JOANN JOSEF			rioponty Typo.	Buplox (E dilito, e
			Mailing Address:		RSON AVE, DETRO	OIT. MI 48214		
			Owner Status:	Non-Owner Oc		,		
			Occupancy:	Occupied				
4	APN: 14005214.		,,.	,			Status:	Sold
Е	Beds:	Baths: 4	Total Rooms:		Heating:	FORCED AIR	Date:	4/25/2024
	SqFt:	3,209	Parking Type:		Cooling:	FAN COOLING	Amount:	\$200,000
5	oqi t.				Floor Covering		Orig. List Date:	
	_ot Size / Acres:	4,792/0.11	Pool:	No	Floor Covering:		Olig. List Date.	



Beds: Baths: 2.5 Last Sale Date: 7/25/2012 SqFt: 2,702 Year Built/Eff: 1926/1926 Last Sale Price: \$1,792 Lot Size/Acres: 4,356/0.1 Est. Value: \$94,000

		2633 Monterey S	t, Detroit, MI 48	206		Property Type:	Duplex (2 units, ar
		Owner Name:	ISOSA USEN	VBUWA			
		Mailing Address:	13114 NAUTIO	CA DR, VAN BURE	N TOWNSHIP, MI	48111	
		Owner Status:	Non-Owner O	ccupied			
		Occupancy:	Occupied				
APN: 10003402.						Status:	Sold
Beds:	Baths: 3	Total Rooms:		Heating:	Hot Water	Date:	8/12/2024
SqFt:	2,888	Parking Type:		Cooling:		Amount:	\$8,500
Lot Size / Acres:	4,356/0.1	Pool:	No	Floor Covering:		Orig. List Date:	
Year Built / Eff:	1926 / 1926					DOM:	
Public Record	Distance	: 0.42 mi Est i	imated Value:	\$84,000	Tax Assessed Va	alue / Year: \$28,	900 / 2024
		3336 Tyler St, De	troit, MI 48238			Property Type:	Duplex (2 units, a
		Owner Name:	LUKE JACOB	I			
		Mailing Address:	203 LA PLAZA	A CT, ROYAL OAK,	MI 48073		
		Owner Status:	Non-Owner O	ccupied			
		Occupancy:	Occupied				
APN: 12004324.						Status:	Sold
Beds: 5	Baths: 2	Total Rooms:		Heating:	FORCED AIR	Date:	3/07/2024
SqFt:	2,600	Parking Type:		Cooling:		Amount:	\$86,500
Lot Size / Acres:	3,920/0.09	Pool:	No	Floor Covering:		Orig. List Date:	
Year Built / Eff:	1927 / 1927					DOM:	
Public Record	Distance	: 0.43 mi Est i	imated Value:	\$109,000	Tax Assessed Va	alue / Year: \$35,	400 / 2024
		3342 Tyler St, De	troit MI 48238			Property Type:	Duplex (2 units, a
		Owner Name:	HYLVL REAL	TY LLC		riopony rypo.	Duplox (2 dilito, c
		Mailing Address:		FER RD, DEARBOR	RN. MI 48126		
		Owner Status:	Non-Owner O		, 10120		
		Occupancy:	Occupied				
APN: 12004323.		o coapancy.	o o o o o o o o o o o o o o o o o o o			Status:	Sold
Beds:	Baths: 2	Total Rooms:		Heating:	Forced air unit	Date:	9/11/2024
SqFt:	2,175	Parking Type:		Cooling:		Amount:	\$1,000
Lot Size / Acres:	3,920/0.09	Pool:	No	Floor Covering:		Orig. List Date:	
Year Built / Eff:	1946 / 1946					DOM:	
				\$62,000			700 / 2024



Beds: Baths: 2.5 Last Sale Date: 7/25/2012 SqFt: 2,702 Year Built/Eff: 1926/1926 Last Sale Price: \$1,792 Lot Size/Acres: 4,356/0.1 Est. Value: \$94,000





Last Sale Date: Beds: Baths: 2.5 7/25/2012 Last Sale Price: SqFt: 2,702 Year Built/Eff: 1926/1926 \$1,792 Lot Size/Acres: 4,356/0.1 Est. Value: \$94,000





Last Sale Date: Beds: Baths: 2.5 7/25/2012 Last Sale Price: SqFt: 2,702 Year Built/Eff: 1926/1926 \$1,792 Lot Size/Acres: 4,356/0.1 Est. Value: \$94,000





Last Sale Date: Beds: Baths: 2.5 7/25/2012 Last Sale Price: SqFt: 2,702 Year Built/Eff: 1926/1926 \$1,792 Lot Size/Acres: 4,356/0.1 Est. Value: \$94,000





Baths: Last Sale Date: 7/25/2012 Beds: 2.5 Last Sale Price: SqFt: 2,702 Year Built/Eff: 1926/1926 \$1,792 Lot Size/Acres: 4,356/0.1 Est. Value: \$94,000



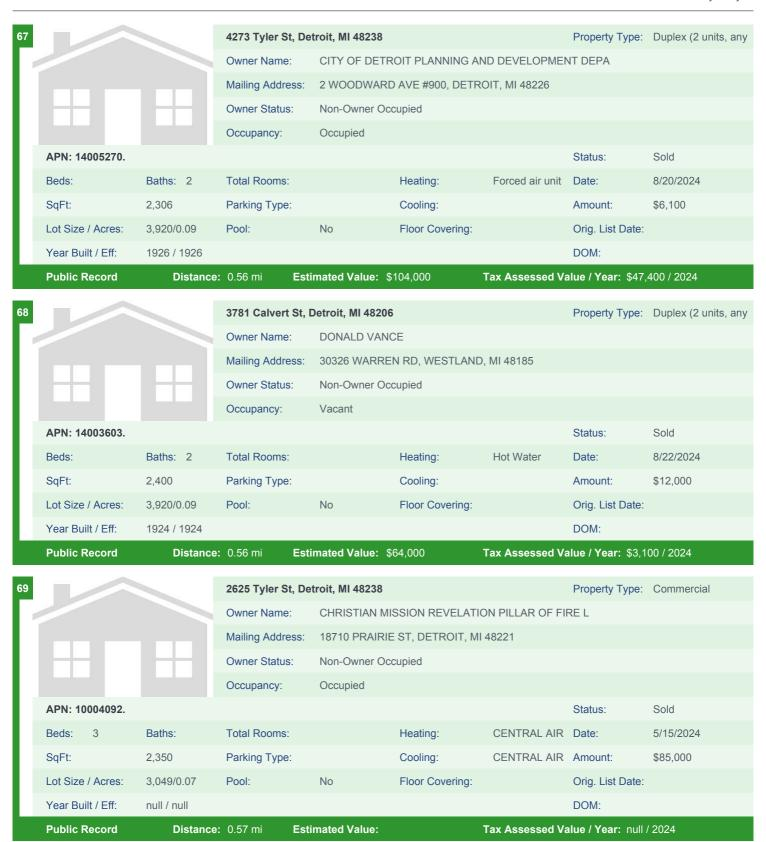


Baths: Last Sale Date: 7/25/2012 Beds: 2.5 Last Sale Price: SqFt: 2,702 Year Built/Eff: 1926/1926 \$1,792 Lot Size/Acres: 4,356/0.1 Est. Value: \$94,000





Last Sale Date: Beds: Baths: 2.5 7/25/2012 Last Sale Price: SqFt: 2,702 Year Built/Eff: 1926/1926 \$1,792 Lot Size/Acres: 4,356/0.1 Est. Value: \$94,000





Baths: Last Sale Date: Beds: 2.5 7/25/2012 Last Sale Price: SqFt: 2,702 Year Built/Eff: 1926/1926 \$1,792 Lot Size/Acres: 4,356/0.1 Est. Value: \$94,000





Baths: Last Sale Date: Beds: 2.5 7/25/2012 Last Sale Price: SqFt: 2,702 Year Built/Eff: 1926/1926 \$1,792 Lot Size/Acres: 4,356/0.1 Est. Value: \$94,000

APN: 12003767. / County: Wayne





3334 Richton St, Detroit, MI 48206-1043 (Duplex (2 units, any combination)) APN: 12003767.

Beds: Baths: Last Sale Date: 7/25/2012 2.5 SqFt: Last Sale Price: 2,702 Year Built/Eff: 1926/1926 \$1,792 Lot Size/Acres: 4,356/0.1 Est. Value: \$94,000





Updated: 4/13/2017

APN: 12004071.

APN: 14004677.

APN: 12003792.

Public Record

Distance: 0.20 mi

Estimated Value: \$101,000

Tax Assessed Value / Year: \$33,900 / 2024

29 2951 Leslie St, Detroit, MI 48238



Public Record

Distance: 0.32 mi

Estimated Value: \$75,000

Tax Assessed Value / Year: \$37,900 / 2024

4211 Sturtevant St, Detroit, MI 48204



Public Record

Distance: 0.34 mi

Estimated Value: \$252,000

Tax Assessed Value / Year: \$50,100 / 2024



3334 Richton St, Detroit, MI 48206-1043 (Duplex (2 units, any combination))

APN: 12003767.

Beds: SqFt: 2,702

Baths: 2.5 Year Built/Eff: 1926/1926 Last Sale Date: Last Sale Price:

7/25/2012 \$1,792

Page:

Lot Size/Acres: 4,356/0.1

Est. Value: \$94,000 4245 Glendale St, Detroit, MI 48238

APN: 14005036.



Public Record

Distance: 0.46 mi

Estimated Value: \$238,000

Tax Assessed Value / Year: \$85,000 / 2024

2966 Tyler St, Detroit, MI 48238 APN: 12004351.



Public Record

Distance: 0.48 mi

Estimated Value: \$76,000

Tax Assessed Value / Year: \$24,900 / 2024

3825 Waverly St, Detroit, MI 48238 APN: 14005356.









Updated: 10/04/2017

Public Record

Distance: 0.49 mi

Estimated Value: \$117,000

Tax Assessed Value / Year: \$44,100 / 2024



3334 Richton St, Detroit, MI 48206-1043 (Duplex (2 units, any combination))

APN: 12003767.

Beds: SqFt: 2,702 Lot Size/Acres: 4,356/0.1 Baths: 2.5 Year Built/Eff: 1926/1926 Last Sale Date: 7/25/2012
Last Sale Price: \$1,792

Est. Value: \$94,000

60 4024 Tyler St, Detroit, MI 48238











coming soon





Updated: 9/26/2017

APN: 14005317.

MLS Distance: 0.49 mi Estimated Value: \$111,000 Tax Assessed Value / Year: \$39,400 / 2024

63 4052 Tyler St, Detroit, MI 48238











Updated: 5/26/2016

APN: 14005525.

Public Record Distance: 0.50 mi Estimated Value: \$213,000 Tax Assessed Value / Year: null / 2024

4025 Clements St, Detroit, MI 48238













Updated: 5/13/2017



3334 Richton St, Detroit, MI 48206-1043 (Duplex (2 units, any combination))

APN: 12003767.

Beds: SqFt: 2,702 Lot Size/Acres: 4,356/0.1

Baths: 2.5 Year Built/Eff: 1926/1926

Last Sale Date: Last Sale Price: 7/25/2012 \$1,792

Est. Value:

\$94,000

APN: 12003767. / County: Wayne

Public Record Distance: 0.60 mi Estimated Value: \$120,000 Tax Assessed Value / Year: \$36,000 / 2024



3334 Richton St, Detroit, MI 48206-1043 (Duplex (2 units, any combination)) APN: 12003767.

Beds: Baths: 2.5 Last Sale Date: 7/25/2012 SqFt: 2,702 Year Built/Eff: 1926/1926 Last Sale Price: \$1,792 Lot Size/Acres: 4,356/0.1 Est. Value: \$94,000