APN: 16041383. / County: Wayne 1/23/2024



Subject Property

20507 Griggs St, Detroit, MI 48221-1011

Owner Name: MICHAEL & PAMELA WELLS

Mailing Address: 7747 PIONEER DR, YPSILANTI, MI 48197-9469

Owner Status: Owner Occupied

Length of Ownership:

Current Occupancy: Non-Owner Occupied

| Property Type: | Single Family Residential | | | | Status: | Off Market |
|-----------------|---------------------------|--------------------------|--|-------------|-----------------|------------|
| Beds: 3 | Baths: 1.0 | Heating: Forced air unit | | Distressed: | No | |
| Total Rooms: | | Cooling: | | | Short Sale: | No |
| SqFt: | 934 | Floor Coverings: | | | HOA/COA: | No |
| Lot Size/Acres: | 4,792 | | | | Total Assd Val: | \$18,700 |
| Year Built/Eff: | 1962 | | | | Land Assd Val: | |
| Parking Type: | | | | | Imp Assd Val: | |
| Pool: | | | | | Assd Year: | 2023 |

Current Listing Status

Listing Status: FAIL

Listing Date: 01/2024

Listing Price: \$70,000

DOM: 96

Price Change Date:

Price Change Amount:

Price Change %:

Public Record Sales

Last Sale Date:

Last Sale Price:

Last Purchase Method:

Prior Sale Date:

Prior Sale Price:

Prior Purchase Method:

MLS Sales

Last Sale Date:

Last Sale Price:

Last Listing Date:

Last DOM:

Prior Sale Date:

Prior Sale Price:

Prior Listing Date:

Prior DOM:

Search Criteria

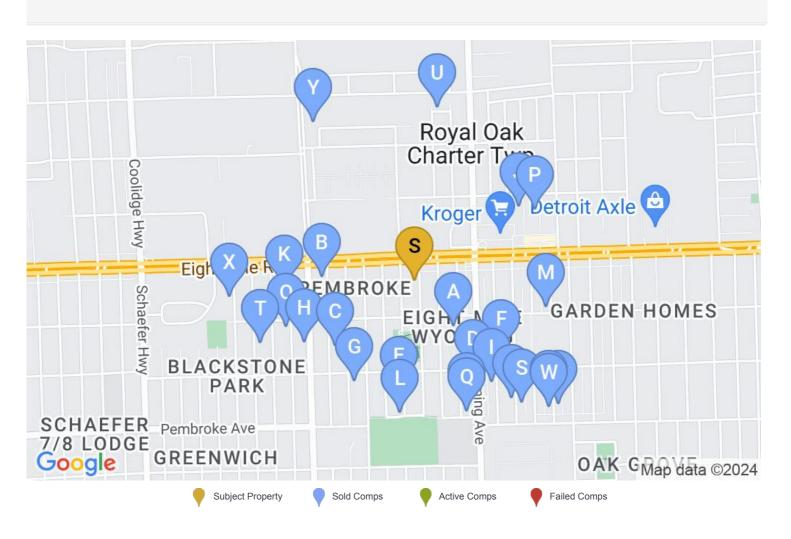
Public Record & MLS **Data Set** Sale Date >= 1/23/2023 **Square Feet** 747 - 1,121

Distance 1 Miles Status SOLD

| Sold Comps | Subject | Low | High | Average |
|-----------------------|------------|------------|------------|------------|
| Sale Price | - | \$53,600 | \$150,000 | \$105,569 |
| SqFt | 934 | 769 | 1,092 | 961 |
| Price/SqFt | - | \$51.59 | \$167.05 | \$111.01 |
| Bedrooms | 3 | 2 | 4 | 3 |
| Baths | 1 | 1 | 3 | 1 |
| Lot Size/Acres | 4,792/0.11 | 2,614/0.06 | 13,068/0.3 | 5,178/0.12 |
| Year Built | 1962 | 1940 | 1973 | 1953 |
| Distance from Subject | - | 0.18 | 0.61 | 0.45 |

| On Market Comps | Subject | Low | High | Average | |
|-----------------|---------|-----|------|---------|--|
| | | | | | |

| Failed Comps | Subject | Low | High | Average | |
|--------------|---------|-----|------|---------|--|
| | | | | | |



APN: 16041383. / County: Wayne

| | Source | Address | Status | Date | Amount | SqFt | PPSqFt. | Beds | Bath | Year Built | Distance |
|------------|---------------|----------------------|--------|------------|---------------|-------|----------|------|------|---------------|----------|
| 9 | Public Record | 20231 Washburn St | Sold | 2/22/2023 | \$67,000 | 988 | \$67.81 | 3 | 1 | 1958 | 0.18 mi |
| 3 | Public Record | 20525 Manor St | Sold | 9/05/2023 | \$85,000 | 933 | \$91.1 | 3 | 1 | 1962 | 0.28 mi |
| | Public Record | 20178 Manor St | Sold | 10/19/2023 | \$76,000 | 826 | \$92.01 | | 1 | 1943 | 0.31 mi |
|) | Public Record | 20053 Wyoming St | Sold | 9/29/2023 | \$70,000 | 1,049 | \$66.73 | 3 | 1 | 1955 | 0.33 mi |
| 3 | MLS | 20007 Birwood St | Sold | 12/2023 | \$62,620/est | 1,033 | \$60.62 | 3 | 1 | 1958 | 0.33 mi |
| 3 | Public Record | 20142 Kentucky St | Sold | 3/24/2023 | \$115,000 | 1,046 | \$109.94 | 3 | 1 | 1956 | 0.34 mi |
| 3 | Public Record | 20032 Monte Vista St | Sold | 3/06/2023 | \$74,000 | 877 | \$84.38 | 3 | 1 | 1944 | 0.35 mi |
| D | MLS | 20195 Meyers Rd | Sold | 10/2023 | \$145,000/est | 868 | \$167.05 | | 3 | 1942 | 0.38 mi |
| | MLS | 20025 Kentucky St | Sold | 01/2023 | \$63,000/est | 960 | \$65.63 | 3 | 1 | 1959 | 0.38 mi |
| D | MLS | 20853 Garden Ln | Sold | 01/2024 | \$135,220/est | 951 | \$142.19 | 3 | 1 | 1961 | 0.38 mi |
| 3 | MLS | 20493 Appoline St | Sold | 08/2023 | \$79,890/est | 774 | \$103.22 | 2 | 1 | 1944 | 0.39 mi |
| 9 | Public Record | 19935 Birwood St | Sold | 2/14/2023 | \$120,000 | 1,060 | \$113.21 | | 1 | 1969 | 0.40 mi |
| И | MLS | 20411 Ohio St | Sold | 11/2023 | \$120,000/est | 1,040 | \$115.38 | 3 | 2 | 1970 | 0.40 mi |
| V | Public Record | 19950 Washburn St | Sold | 6/22/2023 | \$95,000 | 1,046 | \$90.82 | | 1 | 1955 | 0.41 mi |
| | MLS | 20245 Appoline St | Sold | 12/2023 | \$53,600/est | 1,039 | \$51.59 | 2 | 1 | 1942 | 0.41 mi |
| 2 | Public Record | 20843 Parkside Blvd | Sold | 11/16/2023 | \$139,900 | 901 | \$155.27 | 3 | 1 | 1970 | 0.42 mi |
| 3 | MLS | 19936 Washburn St | Sold | 02/2023 | \$84,900/est | 1,046 | \$81.17 | 3 | 1 | 1955 | 0.42 mi |
| ? | MLS | 19973 Indiana St | Sold | 11/2023 | \$120,000/est | 770 | \$155.84 | 2 | 1 | 1944 | 0.45 mi |
| 3 | Public Record | 19960 Indiana St | Sold | 6/30/2023 | \$115,000 | 769 | \$149.54 | 2 | 1 | 1944 | 0.48 mi |
| | Public Record | 20192 Sorrento St | Sold | 8/04/2023 | \$137,000 | 1,062 | \$129 | 3 | 1.5 | 1953 | 0.50 mi |
| D | Public Record | 21406 Majestic Ave | Sold | 10/13/2023 | \$68,000 | 980 | \$69.39 | 3 | 1 | 1962 | 0.52 mi |
| | MLS | 19953 Ohio St | Sold | 07/2023 | \$149,000/est | 1,026 | \$145.22 | 4 | 2 | 1956 | 0.54 mi |
| V | MLS | 19945 Ohio St | Sold | 08/2023 | \$137,000/est | 1,050 | \$130.48 | 3 | 1 | 1945 | 0.55 mi |
| () | MLS | 20471 Ward St | Sold | 10/2023 | \$72,080/est | 807 | \$89.32 | 2 | 1 | 1944 | 0.55 mi |
| 3 | Public Record | 21471 Scotia Ln | Sold | 7/24/2023 | \$120,000 | 989 | \$121.33 | 3 | 1 | 1964 | 0.56 mi |
| | Public Record | 19950 Ohio St | Sold | 4/05/2023 | \$120,000 | 773 | \$155.24 | 3 | 2 | 1944 | 0.57 mi |



20507 Griggs St, Detroit, MI 48221-1011 (Single Family Residential)

APN: 16041383.

3 Baths: Beds: Last Sale Date: SqFt: 934 Year Built/Eff: 1962/1962 Last Sale Price:





APN: 16041383.

3 Baths: Last Sale Date: Beds: SqFt: Last Sale Price: 934 Year Built/Eff: 1962/1962





APN: 16041383.

3 Baths: Last Sale Date: Beds: SqFt: 934 Last Sale Price: Year Built/Eff: 1962/1962

Lot Size/Acres: 4,792/0.11 Est. Value: \$73,260





20507 Griggs St, Detroit, MI 48221-1011 (Single Family Residential) APN: 16041383.

3 Baths: Last Sale Date: Beds: SqFt: 934 Last Sale Price: Year Built/Eff: 1962/1962

Lot Size/Acres: 4,792/0.11 Est. Value: \$73,260





APN: 16041383.

3 Baths: Last Sale Date: Beds: SqFt: 934 Last Sale Price: Year Built/Eff: 1962/1962

Lot Size/Acres: 4,792/0.11 Est. Value: \$73,260





APN: 16041383.

3 Baths: Last Sale Date: Beds: SqFt: 934 Last Sale Price: Year Built/Eff: 1962/1962





MLS

20507 Griggs St, Detroit, MI 48221-1011 (Single Family Residential)

Estimated Value: \$115,611

APN: 16041383.

Distance: 0.45 mi

3 Baths: Last Sale Date: Beds: SqFt: 934 Last Sale Price: Year Built/Eff: 1962/1962

Est. Value: Lot Size/Acres: 4,792/0.11 \$73,260

Tax Assessed Value / Year: \$20,500 / 2023

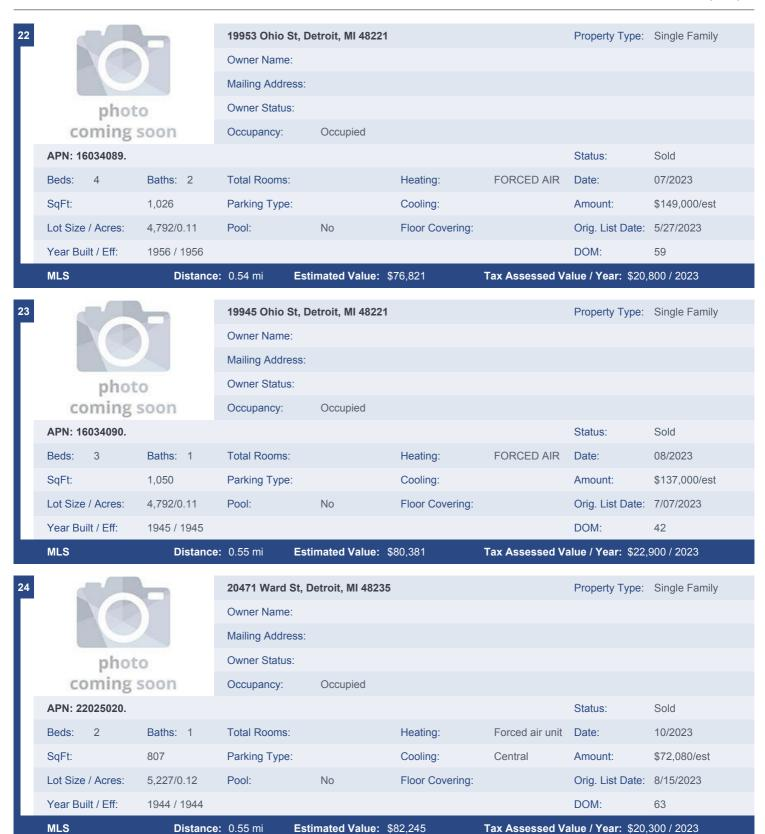




20507 Griggs St, Detroit, MI 48221-1011 (Single Family Residential) APN: 16041383.

3 Baths: Last Sale Date: Beds: SqFt: Last Sale Price: 934 Year Built/Eff: 1962/1962

Lot Size/Acres: 4,792/0.11 Est. Value: \$73,260

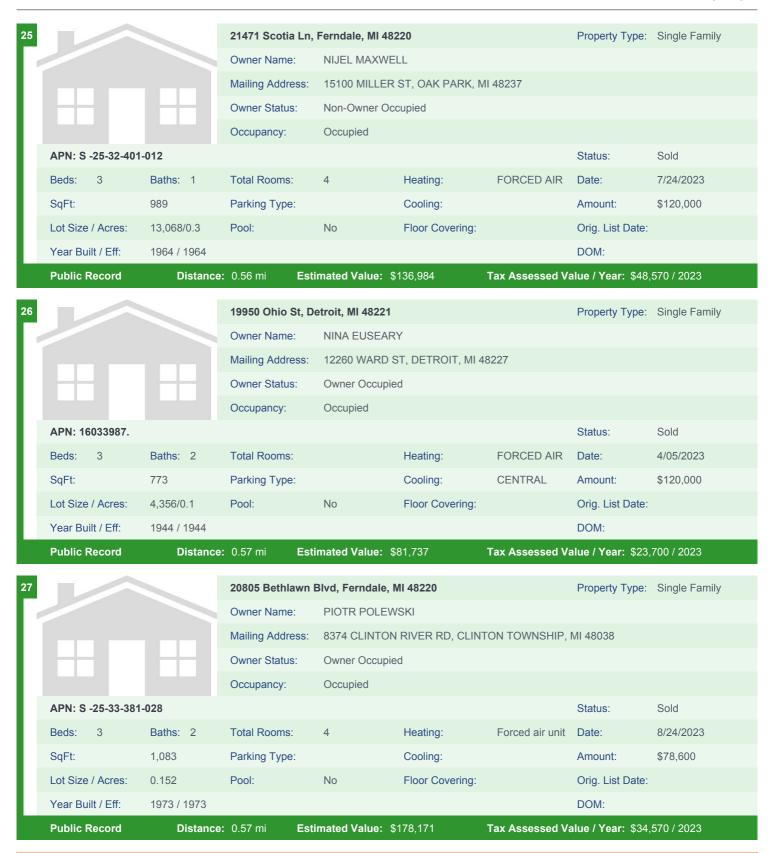




APN: 16041383.

3 Baths: Last Sale Date: Beds: SqFt: 934 Last Sale Price: Year Built/Eff: 1962/1962

Est. Value: Lot Size/Acres: 4,792/0.11 \$73,260

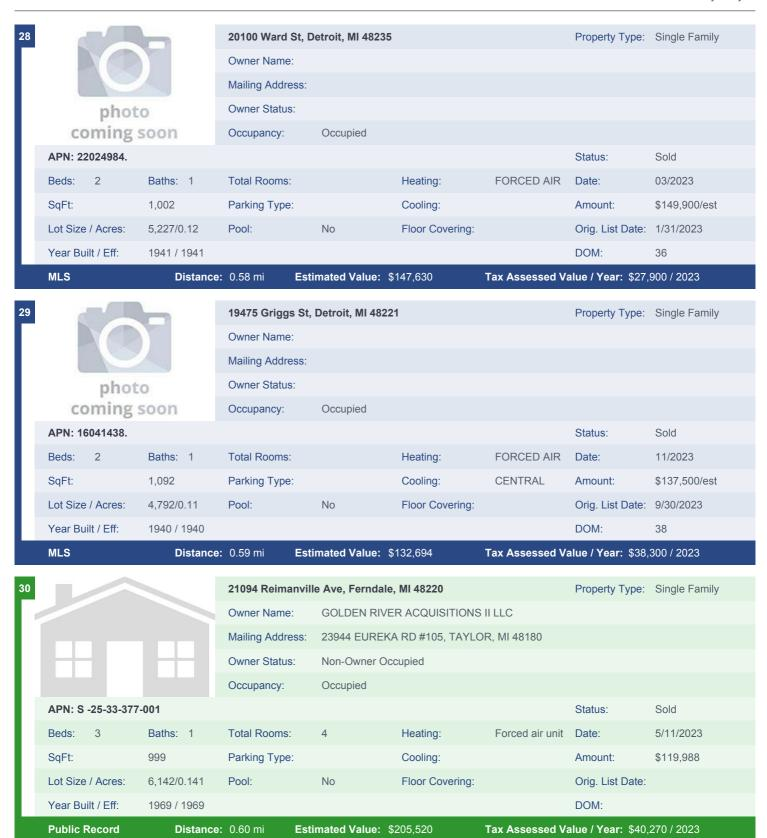




APN: 16041383.

3 Baths: Last Sale Date: Beds: SqFt: Last Sale Price: 934 Year Built/Eff: 1962/1962

Lot Size/Acres: 4,792/0.11 Est. Value: \$73,260



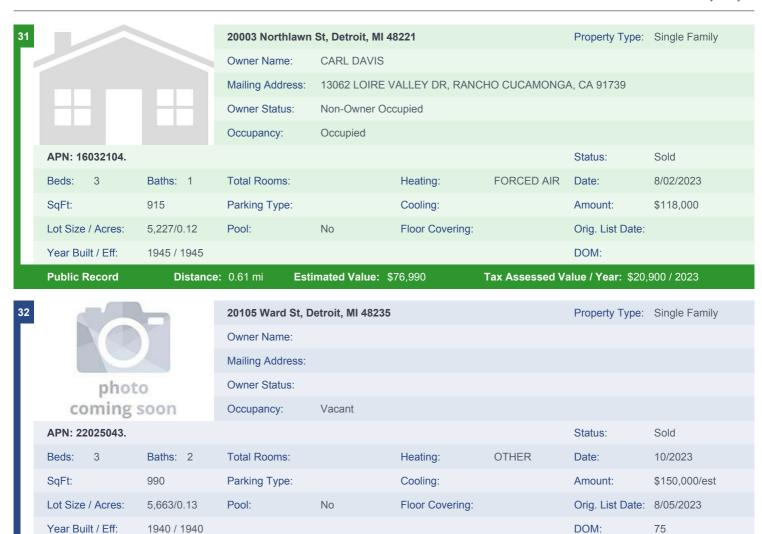


APN: 16041383.

3 Baths: Last Sale Date: Beds: SqFt: 934 Last Sale Price: Year Built/Eff: 1962/1962

Lot Size/Acres: 4,792/0.11 Est. Value: \$73,260

Tax Assessed Value / Year: \$22,300 / 2023





MLS

20507 Griggs St, Detroit, MI 48221-1011 (Single Family Residential)

Estimated Value: \$79,363

APN: 16041383.

Distance: 0.61 mi

Beds: 3 Baths: Last Sale Date: SqFt: 934 Last Sale Price: Year Built/Eff: 1962/1962

Est. Value: \$73,260 Lot Size/Acres: 4,792/0.11

APN: 16044812.

20032 Monte Vista St, Detroit, MI 48221



Distance: 0.35 mi **Public Record** Estimated Value: \$62,518 Tax Assessed Value / Year: \$21,800 / 2023

12 19935 Birwood St, Detroit, MI 48221 APN: 16042327.



Distance: 0.40 mi **Public Record**

Estimated Value: \$96,147

Tax Assessed Value / Year: \$32,200 / 2023

20843 Parkside Blvd, Ferndale, MI 48220











APN: S -25-33-359-023





Updated: 3/16/2017

Public Record

Distance: 0.42 mi

Estimated Value: \$139,932

Tax Assessed Value / Year: \$31,480 / 2023



20507 Griggs St, Detroit, MI 48221-1011 (Single Family Residential)

APN: 16041383.

3 Beds: Baths: 1 Last Sale Date: SqFt: 934 Year Built/Eff: 1962/1962 Last Sale Price:

Lot Size/Acres: 4,792/0.11

Est. Value: \$73,260 19945 Ohio St, Detroit, MI 48221











APN: 16034090.

Updated: 4/16/2015

APN: S -25-33-381-028

MLS Distance: 0.55 mi Estimated Value: \$80,381 Tax Assessed Value / Year: \$22,900 / 2023

20805 Bethlawn Blvd, Ferndale, MI 48220



Public Record

Distance: 0.57 mi

Estimated Value: \$178,171

Tax Assessed Value / Year: \$34,570 / 2023

9 19475 Griggs St, Detroit, MI 48221













APN: 16041438.

Updated: 7/18/2017



20507 Griggs St, Detroit, MI 48221-1011 (Single Family Residential)

APN: 16041383.

Beds: 3 Baths: 1 Last Sale Date: SqFt: 934 Year Built/Eff: 1962/1962 Last Sale Price:

Lot Size/Acres: 4,792/0.11

Est. Value: \$73,260

APN: 16041383. / County: Wayne

MLS Distance: 0.59 mi Estimated Value: \$132,694 Tax Assessed Value / Year: \$38,300 / 2023



20507 Griggs St, Detroit, MI 48221-1011 (Single Family Residential) APN: 16041383.

3 Baths: Last Sale Date: Beds: 1 SqFt: 934 Year Built/Eff: 1962/1962 Last Sale Price: