# Sales Comparable

#### 19300 Ashton Ave, Detroit, MI 48219-2178

APN: 22075239. / County: Wayne 12/01/2023



## **Subject Property**

## 19300 Ashton Ave, Detroit, MI 48219-2178

Owner Name: MRE ACQUISITIONS 19300 ASHTON LLC

Mailing Address: 19300 ASHTON AVE, DETROIT, MI 48219-2178

Owner Status: Owner Occupied

Length of Ownership: 43

**Current Occupancy:** Non-Owner Occupied

Property Type:	Single Family Residential			Status:	Off Market
Beds: 2	Baths: 1.0	Heating: Forced air unit		Distressed:	No
Total Rooms:		Cooling:		Short Sale:	No
SqFt:	714	Floor Coverings:		HOA/COA:	No
Lot Size/Acres:	5,663			Total Assd Val:	\$17,500
Year Built/Eff:	1941			Land Assd Val:	
Parking Type:				Imp Assd Val:	
Pool:				Assd Year:	2023

## **Current Listing Status**

**Listing Status:** SOLD

Listing Date: 06/2020

Listing Price: \$34,940/est

DOM: 27

Price Change Date:

Price Change Amount:

Price Change %:

#### **Public Record Sales**

3/31/2020 Last Sale Date:

Last Sale Price: \$16,000

Last Purchase Method: Cash

Prior Sale Date: 1/16/2009

Prior Sale Price: \$250

Prior Purchase Method: Cash

#### **MLS Sales**

Last Sale Date: 06/2020

Last Sale Price: \$34,940/est

Last Listing Date: 5/24/2020

Last DOM: 27

Prior Sale Date:

Prior Sale Price:

Prior Listing Date:

Prior DOM:

# **Search Criteria**

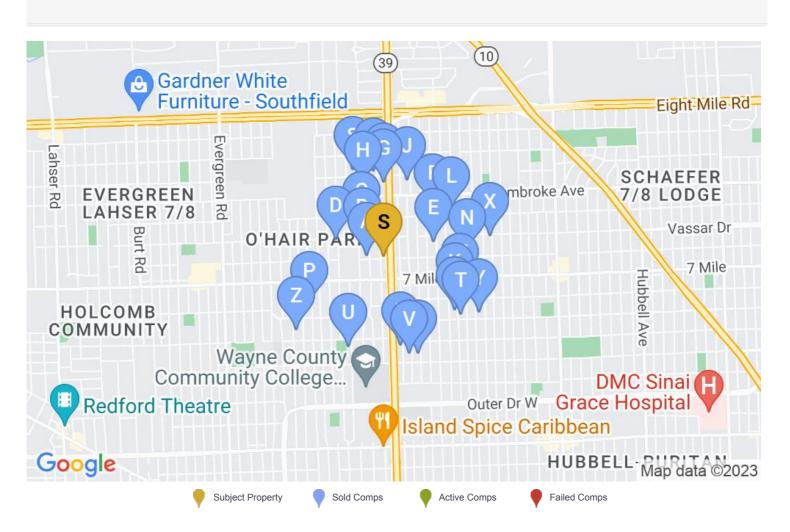
**Data Set** Public Record & MLS Sale Date >= 12/01/2022 **Square Feet** 571 - 857

Distance 1 Miles Status SOLD

Sold Comps	Subject	Low	High	Average		
Sale Price	\$16,000	\$50,000	\$120,000	\$72,624		
SqFt	714	649	844	753		
Price/SqFt	\$22.41	\$68.13	\$142.86	\$96.46		
Bedrooms	2	2	3	2		
Baths	1	1	2	1		
Lot Size/Acres	5,663/0.13	1,742/0.04	6,098/0.14	4,897/0.112		
Year Built	1941	1940	1959	1945		
Distance from Subject	-	0.1	0.7	0.497		

On Market Comps	Subject	Low	High	Average

Failed Comps Subject Low High Average
---------------------------------------



APN: 22075239. / County: Wayne

	Source	Address	Status	Date	Amount	SqFt	PPSqFt.	Beds	Bath	Year Built	Distance
3	MLS	19309 Rosemont Ave	Sold	11/2023	\$64,900/est	654	\$99.24	2	1	1942	0.10 mi
3	Public Record	19372 Glastonbury Rd	Sold	9/18/2023	\$64,900	649	\$100	2	1	1942	0.16 mi
3	Public Record	19472 Glastonbury Rd	Sold	3/01/2023	\$75,000	707	\$106.08	2	1	1941	0.23 mi
	MLS	19379 Greenview Ave	Sold	03/2023	\$69,500/est	820	\$84.76	3	1	1948	0.30 mi
3	MLS	19357 Lindsay St	Sold	03/2023	\$58,000/est	696	\$83.33	2	1	1949	0.31 mi
3	Public Record	19743 Lindsay St	Sold	6/08/2023	\$59,225	696	\$85.09	2	1	1949	0.42 mi
3	Public Record	19949 Southfield Fwy	Sold	12/29/2022	\$110,000	800	\$137.5	3	1	1942	0.44 mi
Ð	Public Record	19941 Rosemont Ave	Sold	4/20/2023	\$83,000	702	\$118.23	2	1	1942	0.45 mi
D	Public Record	19971 Southfield Fwy	Sold	6/01/2023	\$88,000	832	\$105.77	3	1	1942	0.48 mi
)	Public Record	19957 Archdale St	Sold	8/16/2023	\$66,900	819	\$81.68	3	1	1948	0.48 mi
3	Public Record	18905 Biltmore St	Sold	4/03/2023	\$91,000	705	\$129.08		1	1948	0.48 mi
9	Public Record	19719 Biltmore St	Sold	12/19/2022	\$50,000	731	\$68.4	2	1	1949	0.49 mi
1	MLS	18960 Biltmore St	Sold	03/2023	\$67,000/est	695	\$96.4	2	1	1948	0.49 mi
1	Public Record	19308 Ferguson St	Sold	4/05/2023	\$51,500	730	\$70.55		1	1950	0.50 mi
	MLS	20019 Ashton Ave	Sold	01/2023	\$69,000/est	758	\$91.03	2	1	1940	0.51 mi
2	Public Record	18667 Sunderland Rd	Sold	3/27/2023	\$88,639	783	\$113.2		1.5	1944	0.53 mi
3	Public Record	18645 Biltmore St	Sold	9/20/2023	\$75,000	801	\$93.63	2	1	1948	0.53 mi
?	Public Record	18301 Fenmore St	Sold	7/13/2023	\$60,000	734	\$81.74		1	1941	0.54 mi
3	Public Record	20035 Glastonbury Rd	Sold	8/14/2023	\$50,000	677	\$73.86		1	1943	0.55 mi
3	Public Record	18620 Biltmore St	Sold	5/04/2023	\$87,000	708	\$122.88		1	1948	0.57 mi
D	Public Record	18297 Faust Ave	Sold	3/17/2023	\$57,500	844	\$68.13	3	1	1946	0.58 mi
7	Public Record	18245 Archdale St	Sold	4/28/2023	\$95,000	778	\$122.11		1.5	1941	0.60 mi
٧	MLS	18247 Harlow St	Sold	02/2023	\$70,000/est	728	\$96.15	2	1	1941	0.61 mi
<	Public Record	19373 Saint Marys St	Sold	3/27/2023	\$63,000	768	\$82.03	3	1	1950	0.65 mi
3	Public Record	18626 Asbury Park	Sold	9/27/2023	\$63,000	820	\$76.83	3	1	1941	0.66 mi
3	Public Record	18460 Shaftsbury Ave	Sold	6/06/2023	\$74,000	747	\$99.06		1	1944	0.68 mi



19300 Ashton Ave, Detroit, MI 48219-2178 (Single Family Residential)

APN: 22075239.

SqFt:

Beds: 2 Baths: 1

Year Built/Eff: 1941/1941

Last Sale Date: 3/31/2020 Last Sale Price: \$16,000

Lot Size/Acres: 5,663/0.13

714

Est. Value: \$67,090





2 Baths: Last Sale Date: 3/31/2020 Beds: SqFt: Last Sale Price: 714 Year Built/Eff: 1941/1941 \$16,000 Lot Size/Acres: 5,663/0.13 Est. Value: \$67,090



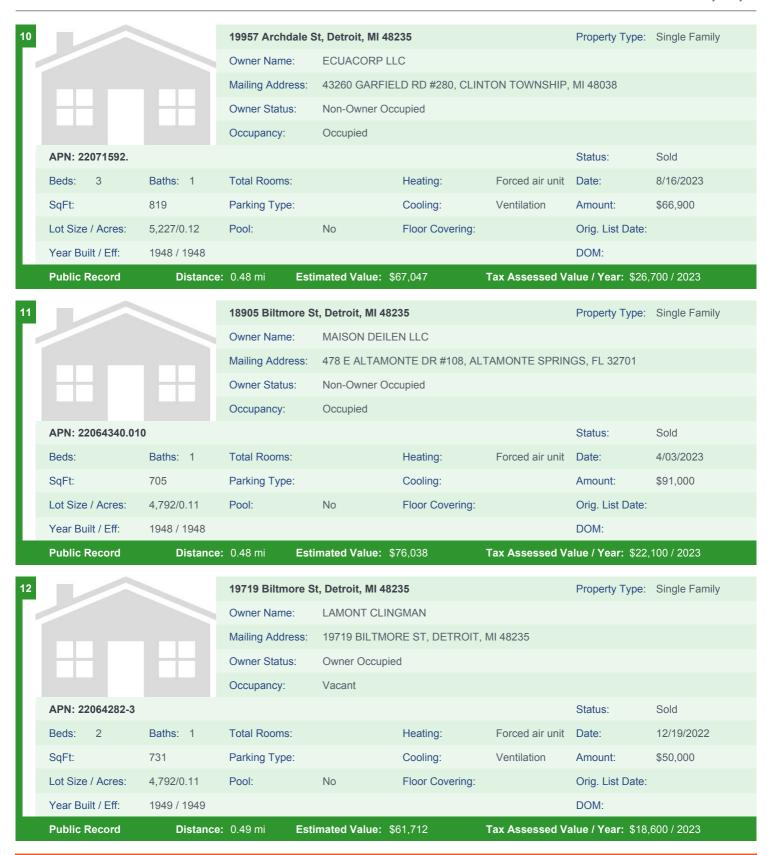


2 Baths: Last Sale Date: 3/31/2020 Beds: SqFt: Last Sale Price: 714 Year Built/Eff: 1941/1941 \$16,000 Est. Value: Lot Size/Acres: 5,663/0.13 \$67,090



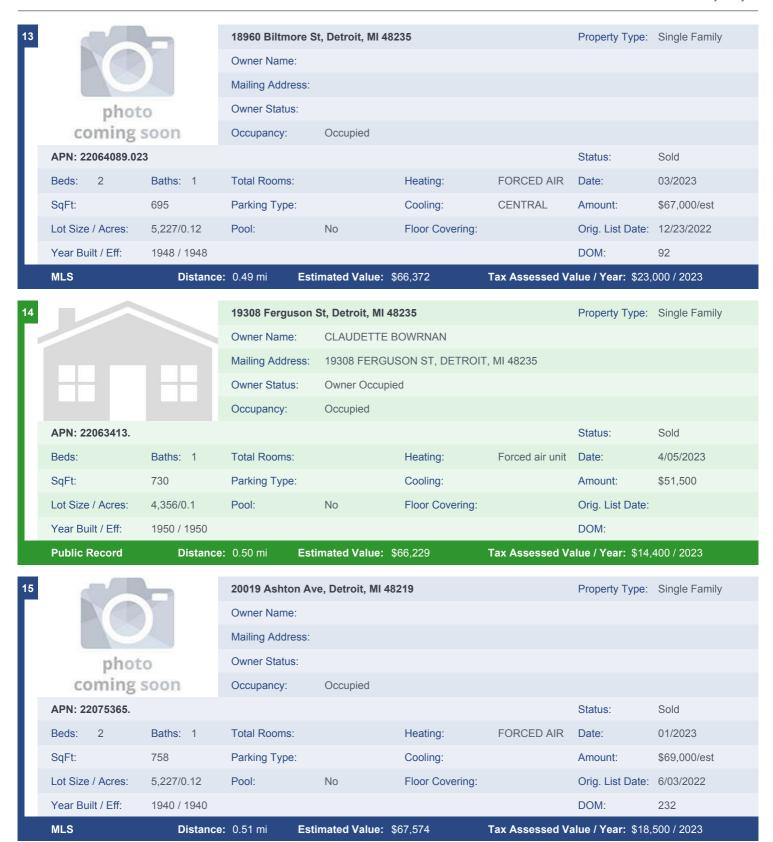


2 Baths: Last Sale Date: 3/31/2020 Beds: SqFt: Last Sale Price: 714 Year Built/Eff: 1941/1941 \$16,000 Lot Size/Acres: 5,663/0.13 Est. Value: \$67,090





2 Baths: Last Sale Date: 3/31/2020 Beds: SqFt: Last Sale Price: 714 Year Built/Eff: 1941/1941 \$16,000 Lot Size/Acres: 5,663/0.13 Est. Value: \$67,090



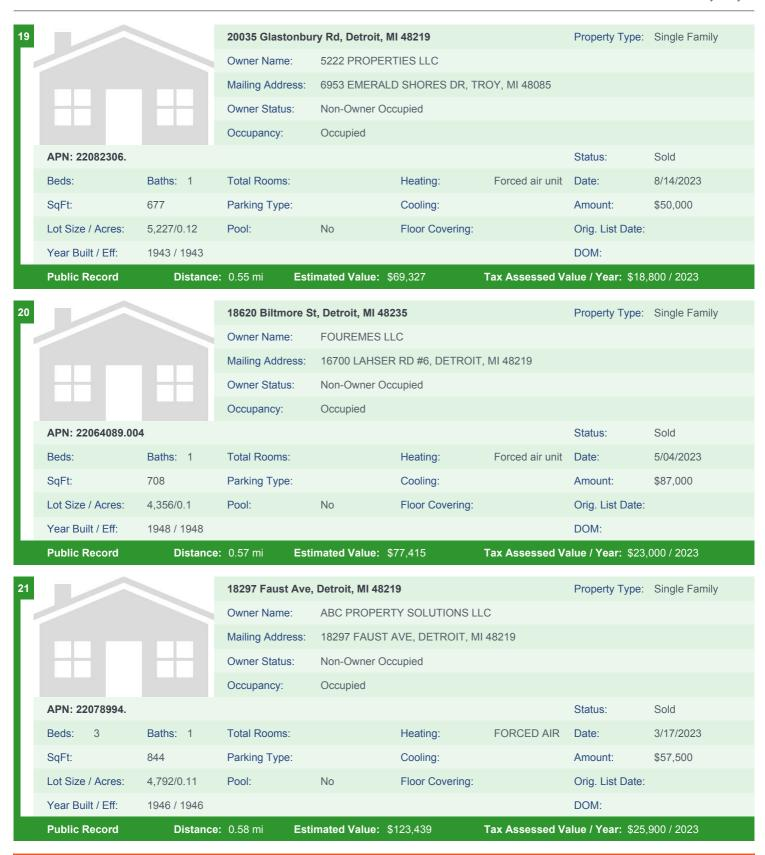


2 Baths: Last Sale Date: 3/31/2020 Beds: SqFt: Last Sale Price: 714 Year Built/Eff: 1941/1941 \$16,000 Lot Size/Acres: 5,663/0.13 Est. Value: \$67,090





2 Baths: Last Sale Date: 3/31/2020 Beds: SqFt: Last Sale Price: 714 Year Built/Eff: 1941/1941 \$16,000 Lot Size/Acres: 5,663/0.13 Est. Value: \$67,090





2 Baths: Last Sale Date: 3/31/2020 Beds: SqFt: Last Sale Price: 714 Year Built/Eff: 1941/1941 \$16,000 Lot Size/Acres: 5,663/0.13 Est. Value: \$67,090





2 Baths: Last Sale Date: 3/31/2020 Beds: SqFt: Last Sale Price: 714 Year Built/Eff: 1941/1941 \$16,000 Lot Size/Acres: 5,663/0.13 Est. Value: \$67,090



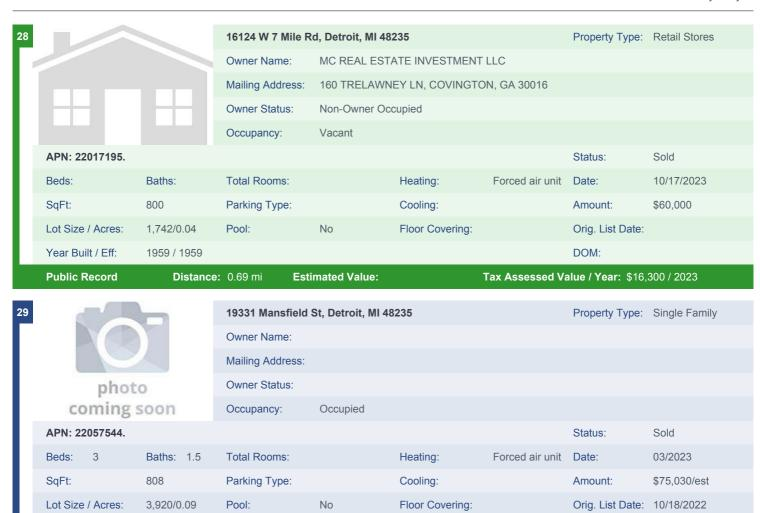


2 Baths: Last Sale Date: 3/31/2020 Beds: SqFt: Last Sale Price: 714 Year Built/Eff: 1941/1941 \$16,000 Lot Size/Acres: 5,663/0.13 Est. Value: \$67,090

DOM:

Tax Assessed Value / Year: \$27,000 / 2023

163





Year Built / Eff:

MLS

1941 / 1941

Distance: 0.70 mi

19300 Ashton Ave, Detroit, MI 48219-2178 (Single Family Residential) APN: 22075239.

Estimated Value: \$84,606

 Beds:
 2
 Baths:
 1
 Last Sale Date:
 3/31/2020

 SqFt:
 714
 Year Built/Eff:
 1941/1941
 Last Sale Price:
 \$16,000

 Lot Size/Acres:
 5,663/0.13
 Est. Value:
 \$67,090

24 19373 Saint Marys St, Detroit, MI 48235





**Public Record** 

Distance: 0.65 mi

Estimated Value: \$75,866

Tax Assessed Value / Year: \$23,000 / 2023

25 18626 Asbury Park, Detroit, MI 48235











APN: 22061567.







Updated: 10/13/2017

**Public Record** 

Distance: 0.66 mi

Estimated Value: \$89,633

Tax Assessed Value / Year: \$32,900 / 2023



19300 Ashton Ave, Detroit, MI 48219-2178 (Single Family Residential)

APN: 22075239.

Beds: 2 SqFt: 714

Lot Size/Acres: 5,663/0.13

Baths: 1 Year Built/Eff: 1941/1941 Last Sale Date: 3/31/2020 Last Sale Price: \$16,000

Est. Value: \$67,090