Sales Comparable

15095 Lesure St, Detroit, MI 48227-3246

APN: 22033221. / County: Wayne 12/20/2023



Subject Property

15095 Lesure St, Detroit, MI 48227-3246

Owner Name: P & B DETROIT LLC

Mailing Address: 6 PARKLANE BLVD, DEARBORN, MI 48126-2696

Owner Status: Owner Occupied

Length of Ownership: 39

Current Occupancy: Vacant

Property Type:	Single Family Residential			Status:	Off Market
Beds: null	Baths: 1.5	Heating: Forced air unit		Distressed:	No
Total Rooms:		Cooling:		Short Sale:	No
SqFt:	1,360	Floor Coverings:		HOA/COA:	No
Lot Size/Acres:	4,356			Total Assd Val:	\$18,400
Year Built/Eff:	1928			Land Assd Val:	
Parking Type:				Imp Assd Val:	
Pool:				Assd Year:	2023

Current Listing Status

Listing Status:

Listing Date:

Listing Price:

DOM:

Price Change Date:

Price Change Amount:

Price Change %:

Public Record Sales

Last Sale Date: 9/02/2020

Last Sale Price: \$47,000

Last Purchase Method: Cash

Prior Sale Date: 2/19/2019

Prior Sale Price: \$13.500

Prior Purchase Method: Cash

MLS Sales

Last Sale Date:

Last Sale Price:

Last Listing Date:

Last DOM:

Prior Sale Date:

Prior Sale Price:

Prior Listing Date:

Prior DOM:

Search Criteria

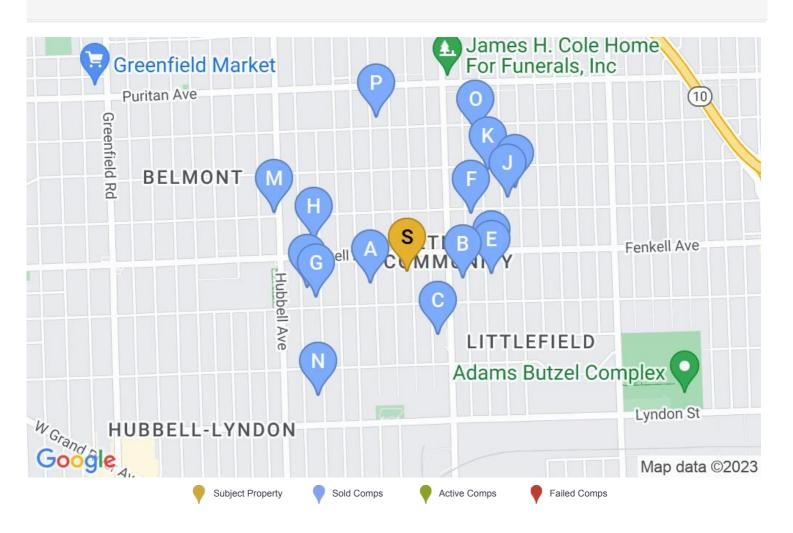
Data Set Public Record & MLS Sale Date >= 12/20/2022 **Square Feet** 1,088 - 1,632

Distance 1 Miles Status SOLD

Sold Comps	Subject	Low	High	Average
Sale Price	\$47,000	\$72,000	\$136,000	\$100,404
SqFt	1,360	1,190	1,624	1,374
Price/SqFt	\$34.56	\$54.05	\$104.94	\$73.13
Bedrooms	-	1	4	3
Baths	2	1	3	1
Lot Size/Acres	4,356/0.1	3,049/0.07	5,663/0.13	4,165/0.096
Year Built	1928	1927	1951	1932
Distance from Subject	-	0.12	0.47	0.32

On Market Comps	Subject	Low	High	Average

Failed Comps	Subject	Low	High	Average	



APN: 22033221. / County: Wayne

	Source	Address	Status	Date	Amount	SqFt	PPSqFt.	Beds	Bath	Year Built	Distance
Α	MLS	15065 Cruse St	Sold	04/2023	\$120,000/est	1,456	\$82.42	4	2	1928	0.12 mi
В	Public Record	15069 Hartwell St	Sold	5/24/2023	\$95,000	1,250	\$76	3	1	1936	0.17 mi
С	MLS	14882 Tracey St	Sold	10/2023	\$95,000/est	1,404	\$67.66	4	2	1929	0.21 mi
D	MLS	15108 Snowden St	Sold	10/2023	\$118,000/est	1,556	\$75.84	4	1.5	1929	0.25 mi
E	Public Record	15080 Snowden St	Sold	2/17/2023	\$85,000	1,192	\$71.31	4	3	1936	0.25 mi
E	MLS	15388 Hartwell St	Sold	11/2023	\$94,860/est	1,408	\$67.37	4	1.5	1928	0.26 mi
G	Public Record	15025 Mark Twain St	Sold	10/13/2023	\$85,000	1,190	\$71.43	3	1	1938	0.28 mi
Н	Public Record	15335 Mark Twain St	Sold	5/24/2023	\$93,000	1,461	\$63.66	3	1	1940	0.29 mi
D	Public Record	15056 Strathmoor St	Sold	9/13/2023	\$72,000	1,299	\$55.43		1	1938	0.30 mi
J	Public Record	15426 Littlefield St	Sold	6/23/2023	\$136,000	1,296	\$104.94	3	1	1927	0.37 mi
K	MLS	15510 Snowden St	Sold	05/2023	\$95,000/est	1,377	\$68.99	3	2	1928	0.39 mi
L	Public Record	15453 Cheyenne St	Sold	3/10/2023	\$72,000	1,332	\$54.05		1	1928	0.41 mi
M	Public Record	15401 Hubbell St	Sold	10/30/2023	\$114,900	1,355	\$84.8	3	1	1951	0.43 mi
N	Public Record	14583 Mark Twain St	Sold	9/18/2023	\$125,000	1,624	\$76.97	3	2	1928	0.46 mi
0	Public Record	15785 Snowden St	Sold	5/31/2023	\$95,000	1,491	\$63.72	3	1	1928	0.46 mi
Р	Public Record	15828 Cruse St	Sold	3/22/2023	\$110,700	1,296	\$85.42	1	1	1928	0.47 mi



15095 Lesure St, Detroit, MI 48227-3246 (Single Family Residential) APN: 22033221.

Beds:

SqFt:

Baths: 1.5 Year Built/Eff: 1928/1928

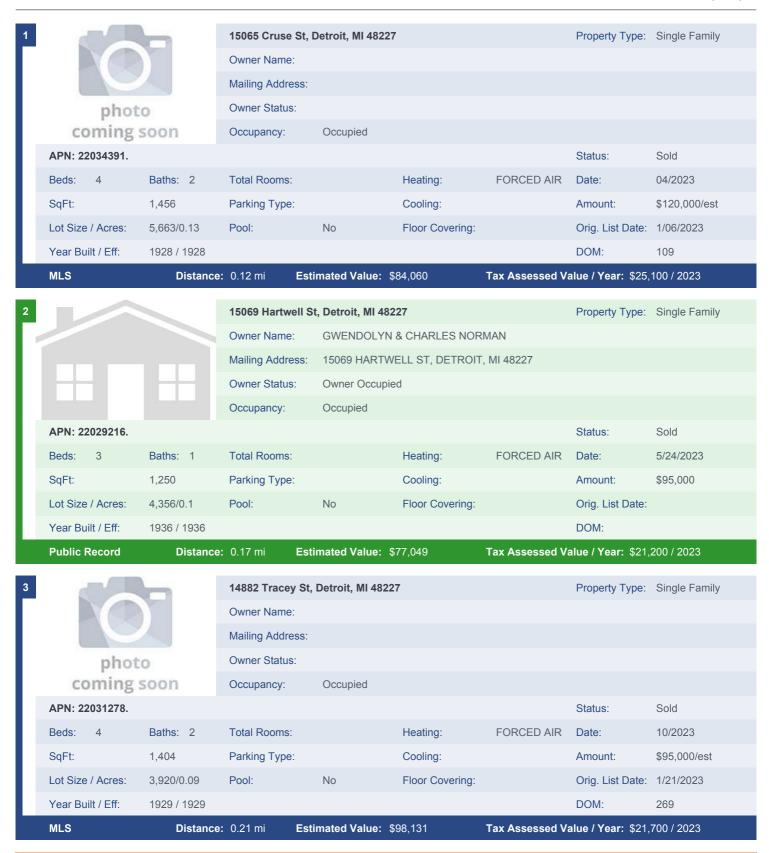
Last Sale Date: 9/02/2020 Last Sale Price: \$47,000

Lot Size/Acres: 4,356/0.1

1,360

Est. Value: \$72,016

Page:



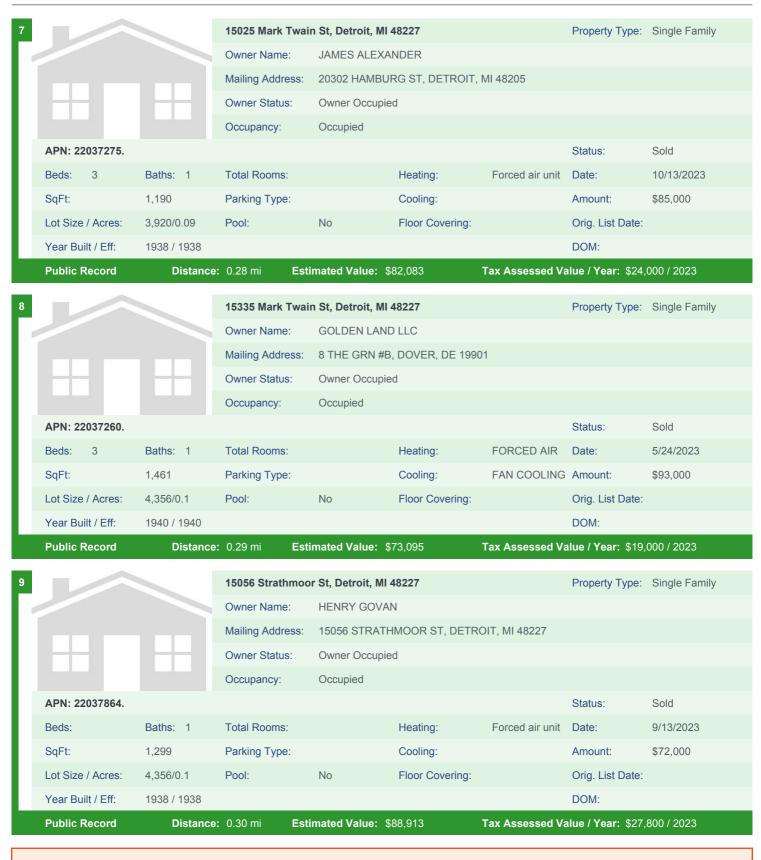


Baths: Last Sale Date: 9/02/2020 Beds: 1.5 SqFt: Last Sale Price: 1,360 Year Built/Eff: 1928/1928 \$47,000 Lot Size/Acres: 4,356/0.1 Est. Value: \$72,016





Baths: Last Sale Date: 9/02/2020 Beds: 1.5 SqFt: Last Sale Price: 1,360 Year Built/Eff: 1928/1928 \$47,000 Lot Size/Acres: 4,356/0.1 Est. Value: \$72,016



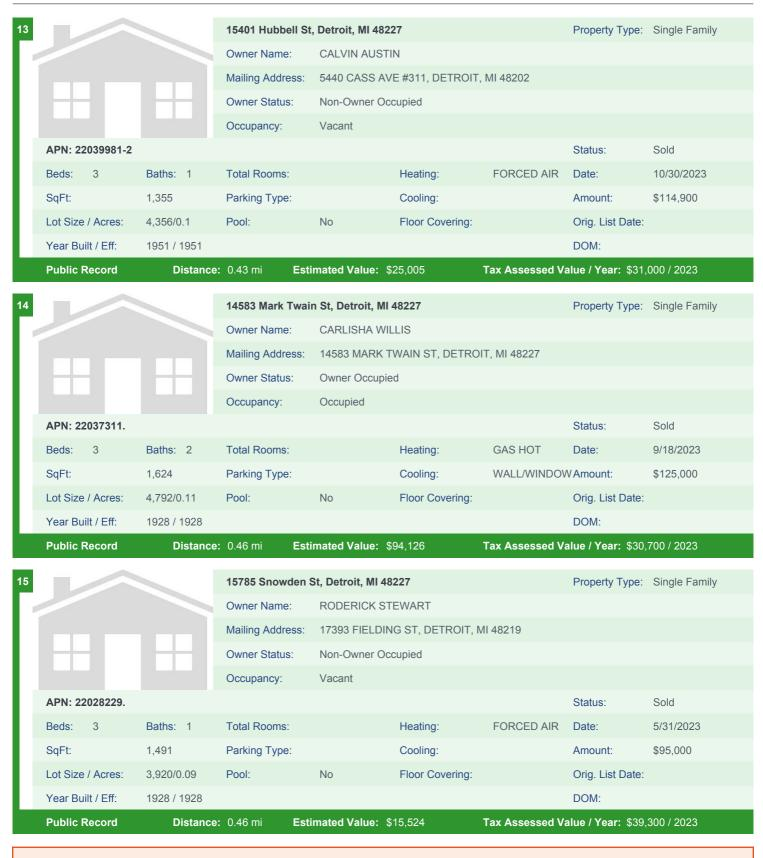


Baths: Last Sale Date: Beds: 1.5 9/02/2020 Last Sale Price: SqFt: 1,360 Year Built/Eff: 1928/1928 \$47,000 Lot Size/Acres: 4,356/0.1 Est. Value: \$72,016





Baths: Last Sale Date: 9/02/2020 Beds: 1.5 SqFt: Last Sale Price: 1,360 Year Built/Eff: 1928/1928 \$47,000 Lot Size/Acres: 4,356/0.1 Est. Value: \$72,016





Baths: Last Sale Date: Beds: 1.5 9/02/2020 SqFt: 1,360 Year Built/Eff: 1928/1928 Last Sale Price: \$47,000 Lot Size/Acres: 4,356/0.1 Est. Value: \$72,016

16	16		15828 Cruse St, Detroit, MI 48227				Property Type:	Single Family
			Owner Name:	MPVB PROP	ERTIES LLC			
			Mailing Address:	4215 SHERIDAN DR, ROYAL OAK, MI 48073				
			Owner Status:	Non-Owner C	Non-Owner Occupied			
			Occupancy:	Vacant				
	APN: 22034194.						Status:	Sold
	Beds: 1	Baths: 1	Total Rooms:		Heating:	Gas	Date:	3/22/2023
	SqFt:	1,296	Parking Type:		Cooling:		Amount:	\$110,700
	Lot Size / Acres:	4,356/0.1	Pool:	No	Floor Covering:		Orig. List Date:	
	Year Built / Eff:	1928 / 1928					DOM:	
	Public Record	Distance:	0.47 mi Es	timated Value:	\$77,229	Tax Assessed Va	alue / Year: \$21,	300 / 2023



Beds: Baths: 1.5 Last Sale Date: 9/02/2020 Year Built/Eff: SqFt: 1,360 1928/1928 Last Sale Price: \$47,000 Lot Size/Acres: 4,356/0.1 Est. Value: \$72,016

Page:

15401 Hubbell St, Detroit, MI 48227











APN: 22039981-2

Updated: 1/30/2017

Public Record

Distance: 0.43 mi

Estimated Value: \$25,005

Tax Assessed Value / Year: \$31,000 / 2023



15095 Lesure St, Detroit, MI 48227-3246 (Single Family Residential)

APN: 22033221.

Beds: SqFt: 1,360 Lot Size/Acres: 4,356/0.1

Baths: 1.5 Year Built/Eff: 1928/1928 Last Sale Date: 9/02/2020 Last Sale Price: \$47,000

Est. Value: \$72,016