
#### 6001 Audubon Rd, Detroit, MI 48224-2601

APN: 21072042. / County: Wayne 3/31/2023



# **Subject Property**

## 6001 Audubon Rd, Detroit, MI 48224-2601

Owner Name: **DRU HARRIS** 

Mailing Address: 6001 AUDUBON RD, DETROIT, MI 48224-2601

Owner Status: Owner Occupied

Length of Ownership: 134

**Current Occupancy:** Vacant

Property Type:	Single Family Reside	Status:	Off Market		
Beds: null	Baths: 1.5	Heating:			Yes
Total Rooms:		Cooling:		Short Sale:	No
SqFt:	1,744	Floor Coverings:	Floor Coverings:		Yes
Lot Size/Acres:	6,534			Total Assd Val:	\$37,800
Year Built/Eff:	1951			Land Assd Val:	
Parking Type:				Imp Assd Val:	
Pool:				Assd Year:	2022

## **Current Listing Status**

Listing Status:

Listing Date:

Listing Price:

DOM:

Price Change Date:

Price Change Amount:

Price Change %:

#### **Public Record Sales**

1/13/2012 Last Sale Date:

Last Sale Price: \$2,379

Last Purchase Method: Cash

Prior Sale Date: 2/17/2009

Prior Sale Price: \$13.000

Prior Purchase Method: Cash

#### **MLS Sales**

Last Sale Date:

Last Sale Price:

Last Listing Date:

Last DOM:

Prior Sale Date:

Prior Sale Price:

Prior Listing Date:

Prior DOM:

# **Search Criteria**

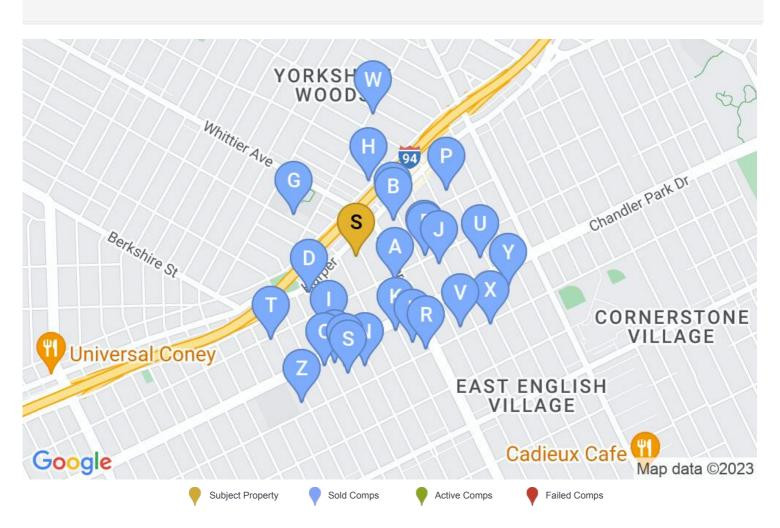
**Data Set** Public Record & MLS Sale Date >= 3/31/2022 Square Feet 1,395 - 2,093

Distance 1 Miles Status SOLD

Sold Comps	Subject	Low	High	Average
Sale Price	\$2,379	\$122,000	\$225,000	\$163,963
SqFt	1,744	1,400	2,092	1,696
Price/SqFt	\$1.36	\$62.24	\$135.95	\$97.03
Bedrooms	-	2	7	4
Baths	2	1	3	2
Lot Size/Acres	6,534/0.15	4,356/0.1	6,970/0.16	5,271/0.121
Year Built	1951	1928	1957	1933
Distance from Subject	-	0.14	0.51	0.326

On Market Comps	Subject	Low	High	Average	

Failed Comps	Subject	Low	High	Average



APN: 21072042. / County: Wayne

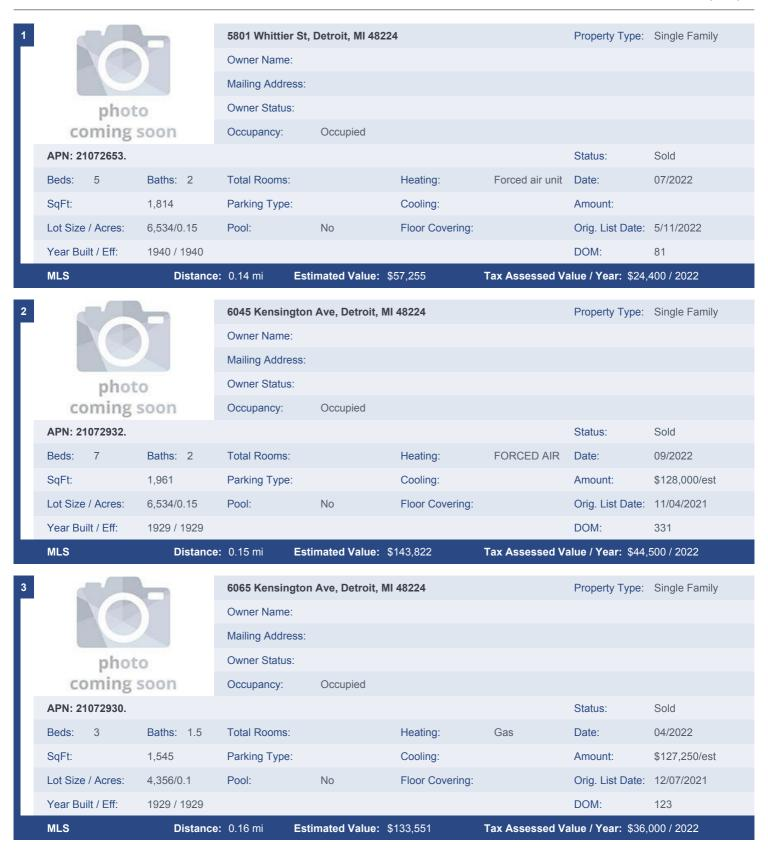
	Source	Address	Status	Date	Amount	SqFt	PPSqFt.	Beds	Bath	Year Built	Distance
Α	MLS	5801 Whittier St	Sold	07/2022		1,814		5	2	1940	0.14 mi
В	MLS	6045 Kensington Ave	Sold	09/2022	\$128,000/est	1,961	\$65.27	7	2	1929	0.15 mi
С	MLS	6065 Kensington Ave	Sold	04/2022	\$127,250/est	1,545	\$82.36	3	1.5	1929	0.16 mi
D	Public Record	5961 Bedford St	Sold	6/03/2022	\$147,000	1,800	\$81.67	5	2	1929	0.18 mi
E	MLS	5912 Kensington Ave	Sold	03/2023	\$191,860/est	1,715	\$111.87	3	2.5	1929	0.20 mi
F	Public Record	5900 Kensington Ave	Sold	9/19/2022	\$158,200	2,050	\$77.17	4	2	1931	0.21 mi
G	Public Record	9348 Courville St	Sold	2/13/2023	\$132,000	1,457	\$90.6	3	1	1936	0.22 mi
H	MLS	9131 Kensington Ave	Sold	05/2022		1,675		4	2	1929	0.23 mi
D	MLS	5751 Bedford St	Sold	04/2022	\$127,000/est	1,424	\$89.19	3	1	1938	0.24 mi
J	Public Record	5783 Yorkshire Rd	Sold	4/04/2022	\$130,000	1,790	\$72.63	4	2	1929	0.25 mi
K	MLS	11920 E Outer Dr	Sold	08/2022	\$170,000/est	1,544	\$110.1	3	1	1939	0.25 mi
L	Public Record	5540 Audubon Rd	Sold	4/22/2022	\$156,000	1,570	\$99.36	3	1.5	1939	0.31 mi
M	MLS	5590 Devonshire Rd	Sold	03/2023		1,520		3	2.5	1929	0.32 mi
N	MLS	5541 Three Mile Dr	Sold	07/2022	\$194,900/est	1,876	\$103.89	3	1	1931	0.33 mi
0)	Public Record	5569 Bedford St	Sold	10/06/2022	\$132,500	2,092	\$63.34		2	1930	0.33 mi
Р	Public Record	6127 Grayton St	Sold	1/26/2023	\$140,000	1,945	\$71.98	4	2	1930	0.34 mi
Q)	MLS	5601 Devonshire Rd	Sold	07/2022		1,400		3	2	1937	0.34 mi
R	Public Record	12130 E Outer Dr	Sold	2/13/2023	\$170,000	1,756	\$96.81	4	2	1937	0.35 mi
S	MLS	5545 Bedford St	Sold	11/2022	\$160,000/est	1,700	\$94.12	3	1.5	1931	0.35 mi
	Public Record	5815 Buckingham Ave	Sold	1/27/2023	\$175,000	1,464	\$119.54	2	1	1930	0.35 mi
U	MLS	5745 Grayton St	Sold	03/2023	\$170,420/est	1,920	\$88.76	4	1.5	1931	0.37 mi
V	MLS	5520 Kensington Ave	Sold	12/2022	\$166,000/est	1,456	\$114.01	3	1	1929	0.37 mi
W	MLS	9275 Grayton St	Sold	04/2022		1,555		3	2	1940	0.43 mi
Х	MLS	5319 Bishop St	Sold	08/2022	\$225,000/est	1,836	\$122.55	3	1	1937	0.45 mi
Y	MLS	5564 Grayton St	Sold	08/2022	\$205,000/est	1,617	\$126.78	3	2	1930	0.46 mi
Z	MLS	5527 Buckingham Ave	Sold	11/2022	\$165,000/est	1,680	\$98.21	4	1	1928	0.47 mi



6001 Audubon Rd, Detroit, MI 48224-2601 (Single Family Residential)

APN: 21072042.

Beds: Baths: 1.5 Last Sale Date: 1/13/2012 Year Built/Eff: Last Sale Price: SqFt: 1,744 1951/1951 \$2,379 Lot Size/Acres: 6,534/0.15 Est. Value: \$125,170





6001 Audubon Rd, Detroit, MI 48224-2601 (Single Family Residential) APN: 21072042.

Beds: Baths: Last Sale Date: 1/13/2012 1.5 SqFt: Last Sale Price: \$2,379 1,744 Year Built/Eff: 1951/1951 Lot Size/Acres: 6,534/0.15 Est. Value: \$125,170



5961 Bedford St, Detroit, MI 48224 Property Type: Single Family

Owner Name: 2020 CHEUNG-MA REVOCABLE TRUST Mailing Address: 1713 TERRACE DR, BELMONT, CA 94002

Owner Status: Non-Owner Occupied

Occupancy: Occupied

Sold Status: Beds: 5 Baths: 2 Total Rooms: Heating: FORCED AIR Date: 6/03/2022 1,800 \$147,000 SqFt: Parking Type: Cooling: Amount: Lot Size / Acres: 6,970/0.16 Pool: No Floor Covering: Orig. List Date: Year Built / Eff: 1929 / 1929 DOM:

**Public Record** Distance: 0.18 mi Estimated Value: \$77,350 Tax Assessed Value / Year: \$31,600 / 2022



5912 Kensington Ave, Detroit, MI 48224

Property Type: Single Family

Property Type: Single Family

Owner Name:

Mailing Address:

Owner Status:

Occupancy: Occupied

APN: 21072850. Status: Sold Baths: 2.5 **Total Rooms:** Gas 03/2023 Beds: Heating: Date: 1,715 \$191,860/est SqFt: Parking Type: Cooling: Amount: Lot Size / Acres: 5.663/0.13 Pool: Nο Floor Covering: Orig. List Date: 3/03/2023 Year Built / Eff: 1929 / 1929 DOM: 8

MLS Distance: 0.20 mi Estimated Value: \$179,067 Tax Assessed Value / Year: \$44,300 / 2022

Photo Not Available

5900 Kensington Ave, Detroit, MI 48224

LINDA WILCOX Owner Name:

6262 93RD TER N, PINELLAS PARK, FL 33782 Mailing Address:

Owner Status: Non-Owner Occupied

Occupancy: Occupied

APN: 21072849. Status: Sold 9/19/2022 Beds: Baths: 2 **Total Rooms:** Heating: FORCED AIR Date: SqFt: 2,050 Parking Type: Cooling: Amount: \$158,200

Lot Size / Acres: 5.663/0.13 Pool: Nο Floor Covering: Orig. List Date:

Year Built / Eff: 1931 / 1931 DOM:

**Public Record** Distance: 0.21 mi Estimated Value: \$154,338 Tax Assessed Value / Year: \$38,100 / 2022



6001 Audubon Rd, Detroit, MI 48224-2601 (Single Family Residential) APN: 21072042.

Beds: Baths: Last Sale Date: 1/13/2012 1.5 SqFt: Last Sale Price: \$2,379 1,744 Year Built/Eff: 1951/1951 Lot Size/Acres: 6,534/0.15 Est. Value: \$125,170

9348 Courville St, Detroit, MI 48224 Property Type: Single Family Owner Name: MAUREEN KENNY Photo Not Mailing Address: 9348 COURVILLE ST, DETROIT, MI 48224 Available Owner Status: Owner Occupied Occupancy: Occupied APN: 21071548. Status: Sold Beds: Baths: 1 Total Rooms: Heating: FORCED AIR Date: 2/13/2023 \$132,000 SqFt: 1.457 Parking Type: Cooling: Amount: Lot Size / Acres: 4,356/0.1 Pool: No Floor Covering: Orig. List Date: Year Built / Eff: 1936 / 1936 DOM: **Public Record** Distance: 0.22 mi Estimated Value: \$31,126 Tax Assessed Value / Year: \$19,900 / 2022 9131 Kensington Ave, Detroit, MI 48224 Property Type: Single Family Owner Name: Mailing Address: Owner Status: photo coming soon Occupancy: Occupied APN: 21072929. Status: Sold Forced air unit Date: 05/2022 Baths: 2 Total Rooms: Beds: Heating: 1,675 SqFt: Parking Type: Cooling: Amount: Lot Size / Acres: 4.356/0.1 Pool: Nο Floor Covering: Orig. List Date: 3/15/2022 Year Built / Eff: 1929 / 1929 DOM: 67 MLS Distance: 0.23 mi Estimated Value: \$122,534 Tax Assessed Value / Year: \$11,000 / 2022 5751 Bedford St, Detroit, MI 48224 Property Type: Single Family Owner Name: Mailing Address: Owner Status: photo coming soon Occupancy: Occupied APN: 21070917. Sold Status:

Beds: Baths: 1 Total Rooms: Heating: FORCED AIR Date: 04/2022 SqFt: 1,424 Parking Type: Cooling: Amount: \$127,000/est Orig. List Date: 12/17/2021 Lot Size / Acres: 4.792/0.11 Pool: Nο Floor Covering: Year Built / Eff: 1938 / 1938 DOM: 113 MLS Distance: 0.24 mi Estimated Value: \$124,480 Tax Assessed Value / Year: \$24,100 / 2022



6001 Audubon Rd, Detroit, MI 48224-2601 (Single Family Residential) APN: 21072042.

Beds: Baths: Last Sale Date: 1/13/2012 1.5 SqFt: Last Sale Price: \$2,379 1,744 Year Built/Eff: 1951/1951 Lot Size/Acres: 6,534/0.15 Est. Value: \$125,170

4/04/2022

Property Type: Single Family

Photo Not Available

4

Baths: 2

5783 Yorkshire Rd, Detroit, MI 48224

**NEIL & DAWN MCLAUGHLIN** 

Mailing Address: 2250 PINEHURST AVE, CHESTERTON, IN 46304

Heating:

FORCED AIR

Owner Status: Non-Owner Occupied

Occupancy: Occupied

Owner Name:

Total Rooms:

APN: 21073343. Sold Status:

1,790 \$130,000 SqFt: Parking Type: Cooling: Amount:

Lot Size / Acres: 5,663/0.13 Pool: No Floor Covering: Orig. List Date:

Year Built / Eff: 1929 / 1929 DOM:

**Public Record** Distance: 0.25 mi Estimated Value: \$112,822 Tax Assessed Value / Year: \$31,400 / 2022

Beds:



11920 E Outer Dr. Detroit, MI 48224

Property Type: Single Family

Date:

Owner Name:

Mailing Address:

Owner Status:

Occupancy: Occupied

APN: 21081131. Status: Sold Baths: 1 Total Rooms: FORCED AIR 08/2022 Beds: Heating: Date: 1,544 CENTRAL \$170,000/est SqFt: Parking Type: Cooling: Amount: Lot Size / Acres: 5.227/0.12 Pool: Nο Floor Covering: Orig. List Date: 6/08/2022 Year Built / Eff: 1939 / 1939 DOM: 78

MLS Distance: 0.25 mi Estimated Value: \$168,851 Tax Assessed Value / Year: \$900 / 2022



5.663/0.13

Pool:

5540 Audubon Rd, Detroit, MI 48224

Property Type: Single Family

Orig. List Date:

WB PROPERTIES USA LIMITED PARTNERSHIP Owner Name:

Mailing Address: 43260 GARFIELD RD #280, CLINTON TOWNSHIP, MI 48038

Owner Status: Owner Occupied

Occupancy: Occupied

APN: 21071913. Status: Sold

4/22/2022 Beds: Baths: 1.5 **Total Rooms:** Heating: Forced air unit Date:

SqFt: 1,570 Parking Type: Cooling: Amount: \$156,000

Nο Year Built / Eff: 1939 / 1939 DOM:

**Public Record** Distance: 0.31 mi Estimated Value: \$99,316 Tax Assessed Value / Year: \$24,400 / 2022

Lot Size / Acres:

6001 Audubon Rd, Detroit, MI 48224-2601 (Single Family Residential) APN: 21072042.

Beds: Baths: Last Sale Date: 1/13/2012 1.5 SqFt: Last Sale Price: \$2,379 1,744 Year Built/Eff: 1951/1951 Lot Size/Acres: 6,534/0.15 Est. Value: \$125,170

Floor Covering:

	ype: Single Family
photo Coming soon Occupancy: Occupied  APN: 21070481.  Beds: 3 Baths: 2.5 Total Rooms: Heating: Forced air unit Date:  SqFt: 1,520 Parking Type: Cooling: Amount:  Lot Size / Acres: 4,792/0.11 Pool: No Floor Covering: Orig. List	
Coming Soon Occupancy: Occupied  APN: 21070481. Status:  Beds: 3 Baths: 2.5 Total Rooms: Heating: Forced air unit Date:  SqFt: 1,520 Parking Type: Cooling: Amount:  Lot Size / Acres: 4,792/0.11 Pool: No Floor Covering: Orig. List	
APN: 21070481.  Beds: 3 Baths: 2.5 Total Rooms: Heating: Forced air unit Date:  SqFt: 1,520 Parking Type: Cooling: Amount:  Lot Size / Acres: 4,792/0.11 Pool: No Floor Covering: Orig. List	
Beds:3Baths:2.5Total Rooms:Heating:Forced air unitDate:SqFt:1,520Parking Type:Cooling:Amount:Lot Size / Acres:4,792/0.11Pool:NoFloor Covering:Orig. List	
SqFt: 1,520 Parking Type: Cooling: Amount:  Lot Size / Acres: 4,792/0.11 Pool: No Floor Covering: Orig. List	Sold
Lot Size / Acres: 4,792/0.11 Pool: No Floor Covering: Orig. List	03/2023
Voca Politi / Eff. 4000 / 4000	Date: 10/16/2022
Year Built / Eff: 1929 / 1929 DOM:	146
MLS Distance: 0.32 mi Estimated Value: \$184,205 Tax Assessed Value / Year	\$24,300 / 2022

5541 Three Mile Dr, Detroit, MI 48224 Property Type: Single Family Owner Name: Mailing Address: Owner Status: photo coming soon Occupancy: Occupied APN: 21071244. Status: Sold 3 Baths: 1 **Total Rooms:** Heating: FORCED AIR 07/2022 Beds: Date: SqFt: 1,876 Cooling: WINDOW UNIT Amount: \$194,900/est Parking Type: Lot Size / Acres: 4,792/0.11 Pool: No Floor Covering: Orig. List Date: 5/24/2022 Year Built / Eff: 1931 / 1931 DOM: 65 MLS Distance: 0.33 mi Estimated Value: \$155,111 Tax Assessed Value / Year: \$29,700 / 2022

15 5569 Bedford St, Detroit, MI 48224 Property Type: Single Family YING KEMPSTER Owner Name: Photo Not 9140 THILOW DR, SACRAMENTO, CA 95826 Mailing Address: Available Owner Status: Non-Owner Occupied Occupancy: Vacant APN: 21070928. Status: Sold Forced air unit Date: 10/06/2022 Beds: Baths: 2 **Total Rooms:** Heating: SqFt: 2,092 Parking Type: Cooling: Amount: \$132,500 Lot Size / Acres: 4,792/0.11 Pool: Nο Floor Covering: Orig. List Date: Year Built / Eff: 1930 / 1930 DOM:



**Public Record** 

6001 Audubon Rd, Detroit, MI 48224-2601 (Single Family Residential) APN: 21072042.

Estimated Value: \$121,616

 Beds:
 Baths:
 1.5
 Last Sale Date:
 1/13/2012

 SqFt:
 1,744
 Year Built/Eff:
 1951/1951
 Last Sale Price:
 \$2,379

 Lot Size/Acres:
 6,534/0.15
 Est. Value:
 \$125,170

Distance: 0.33 mi

Tax Assessed Value / Year: \$33,000 / 2022

Sold



6127 Grayton St, Detroit, MI 48224

Property Type: Single Family

Owner Name:

MARCO SBROCCA

Mailing Address: 17330 KENTUCKY ST, DETROIT, MI 48221

Owner Status: Non-Owner Occupied

Occupancy: Occupied

APN: 21074156.

SqFt:

Status:

Cooling:

Beds: 4 Baths: 2 Total Rooms: Heating: FORCED AIR Date: 1/26/2023 1,945 \$140,000

Lot Size / Acres: 5,663/0.13 Pool: No Floor Covering: Orig. List Date:

Year Built / Eff: 1930 / 1930 DOM:

**Public Record** 

Distance: 0.34 mi

Estimated Value: \$131,940

Tax Assessed Value / Year: \$17,800 / 2022

Amount:



5601 Devonshire Rd, Detroit, MI 48224

Property Type: Single Family

Owner Name:

Parking Type:

Mailing Address:

Owner Status:

Occupancy: Occupied

APN: 21070562. Status: Sold

3 Baths: 2 Total Rooms: FORCED AIR, 07/2022 Beds: Heating: Date:

1,400 CEILING FAN Amount: SqFt: Parking Type: Cooling:

Lot Size / Acres: 4.792/0.11 Pool: Nο Floor Covering: Orig. List Date: 5/25/2022

Year Built / Eff: 1937 / 1937 DOM: 63

MLS Distance: 0.34 mi Estimated Value: \$57,778 Tax Assessed Value / Year: \$30,700 / 2022



12130 E Outer Dr, Detroit, MI 48224

Property Type: Single Family

TIMOTHY MEYERS & ZOE FIELDS Owner Name:

Mailing Address: 419 PARK AVE #1, ROYAL OAK, MI 48067

Owner Status: Owner Occupied

Occupancy: Occupied

APN: 21081147. Status: Sold

2/13/2023 Beds: Baths: 2 **Total Rooms:** Heating: FORCED AIR Date: SqFt: 1,756 Parking Type: Cooling: Amount: \$170,000

Lot Size / Acres: 6.970/0.16 Pool: Nο Floor Covering: Orig. List Date:

Year Built / Eff: 1937 / 1937 DOM:

**Public Record** Distance: 0.35 mi Estimated Value: \$178,878 Tax Assessed Value / Year: \$28,000 / 2022



6001 Audubon Rd, Detroit, MI 48224-2601 (Single Family Residential) APN: 21072042.

Beds: Baths: Last Sale Date: 1/13/2012 1.5 SqFt: Last Sale Price: \$2,379 1,744 Year Built/Eff: 1951/1951

Lot Size/Acres: 6,534/0.15 Est. Value: \$125,170

9	5545 Bedford	St, Detroit, MI 48	224		Property Type:	Single Family
	Owner Name:					
	Mailing Addres	SS:				
photo	Owner Status:					
coming soon	Occupancy:	Vacant				
APN: 21070931.					Status:	Sold
Beds: 3 Baths: 1.5	Total Rooms:		Heating:	FORCED AIR	Date:	11/2022
SqFt: 1,700	Parking Type:		Cooling:	FAN COOLING	Amount:	\$160,000/est
Lot Size / Acres: 4,792/0.11	Pool:	No	Floor Covering:		Orig. List Date:	7/28/2022
Year Built / Eff: 1931 / 1931					DOM:	126
MLS Distance	: 0.35 mi	Estimated Value:	\$178,664	Tax Assessed Va	alue / Year: \$24,	000 / 2022

Photo Not Available

5815 Buckingham Ave, Detroit, MI 48224 Property Type: Single Family

Owner Name: JONATHAN & DOROTHEA JACKSON

Mailing Address: 1780 VAN DYKE ST #B25, DETROIT, MI 48214

Owner Status: Owner Occupied

Occupancy: Occupied

APN: 21069787. Status: Sold Baths: 1 **Total Rooms:** Heating: **HOT WATER** 1/27/2023 Beds: Date: SqFt: 1,464 Cooling: **CEILING FAN** Amount: \$175,000 Parking Type: Floor Covering: Lot Size / Acres 4,792/0.11 Pool: No Orig. List Date: Year Built / Eff: 1930 / 1930 DOM:

**Public Record** Distance: 0.35 mi Estimated Value: \$176,558 Tax Assessed Value / Year: \$25,200 / 2022



5745 Grayton St, Detroit, MI 48224

Property Type: Single Family

Owner Name:

Mailing Address:

Owner Status:

Occupancy:

coming soon Occupied APN: 21074183. Status: Sold Gas 03/2023 Beds: Baths: 1.5 **Total Rooms:** Heating: Date: SqFt: 1,920 Parking Type: Cooling: Amount: \$170,420/est Lot Size / Acres: 5,663/0.13 Orig. List Date: 12/01/2022 Pool: Nο Floor Covering: Year Built / Eff: 1931 / 1931 DOM: 111

MLS Distance: 0.37 mi Estimated Value: \$174,760 Tax Assessed Value / Year: \$46,100 / 2022



6001 Audubon Rd, Detroit, MI 48224-2601 (Single Family Residential) APN: 21072042.

Beds: Baths: Last Sale Date: 1/13/2012 1.5 SqFt: Last Sale Price: \$2,379 1,744 Year Built/Eff: 1951/1951 Est. Value: Lot Size/Acres: 6,534/0.15 \$125,170

	d			5520 Kensington	n Ave, Detroit, M	l 48224		Property Type:	Single Family
				Owner Name:					
				Mailing Address:					
		phot	0	Owner Status:					
	coming soon			Occupancy:	Occupied				
A		072829.						Status:	Sold
В	eds:	3	Baths: 1	Total Rooms:		Heating:	RADIANT	Date:	12/2022
S	qFt:		1,456	Parking Type:		Cooling:	FAN COOLING	Amount:	\$166,000/est
Lo	ot Size /	Acres:	5,663/0.13	Pool:	No	Floor Covering:		Orig. List Date:	7/17/2022
Ye	ear Buil	t / Eff:	1929 / 1929					DOM:	145
М	LS		Distance:	: 0.37 mi <b>Es</b> t	timated Value: \$	3119,382	Tax Assessed Va	ilue / Year: \$34,	800 / 2022
	-			9275 Gravton St	, Detroit, MI 4822	24		Property Type:	Single Family
			Owner Name:	,			1 3 31	,	
			Mailing Address:						
		photo	0	Owner Status:					
	co	mings		Occupancy:	Occupied				
A		074128.						Status:	Sold
В	eds:	3	Baths: 2	Total Rooms:		Heating:	FORCED AIR	Date:	04/2022
S	qFt:		1,555	Parking Type:		Cooling:		Amount:	
Lo	ot Size /	Acres:	4,792/0.11	Pool:	No	Floor Covering:		Orig. List Date:	3/12/2022
Ye	ear Buil	t / Eff:	1940 / 1940					DOM:	47
М	LS		Distance	: 0.43 mi <b>Es</b> t	timated Value: \$	30,531	Tax Assessed Va	ilue / Year: \$28,	500 / 2022
	d			5319 Bishop St,	Detroit, MI 48224	1		Property Type:	Single Family
		10		Owner Name:					
				Mailing Address:					
		phot	0	Owner Status:					
	СО	mings		Occupancy:	Occupied				
A		073747.						Status:	Sold
В	eds:	3	Baths: 1	Total Rooms:		Heating:	FORCED AIR	Date:	08/2022
S	qFt:		1,836	Parking Type:		Cooling:		Amount:	\$225,000/est
Lo	ot Size	Acres:	4,792/0.11	Pool:	No	Floor Covering:		Orig. List Date:	6/27/2022



Year Built / Eff:

MLS

1937 / 1937

Distance: 0.45 mi

6001 Audubon Rd, Detroit, MI 48224-2601 (Single Family Residential) APN: 21072042.

Estimated Value: \$219,392

 Beds:
 Baths:
 1.5
 Last Sale Date:
 1/13/2012

 SqFt:
 1,744
 Year Built/Eff:
 1951/1951
 Last Sale Price:
 \$2,379

 Lot Size/Acres:
 6,534/0.15
 Est. Value:
 \$125,170

DOM:

Tax Assessed Value / Year: null / 2022

40

		5564 Graytor	St, Detroit, MI 482	224		Property Type:	Single Family
NO		Owner Name:					
			ss:				
photo		Owner Status	:				
coming	soon	Occupancy:	Occupied				
APN: 21074012.						Status:	Sold
Beds: 3	Baths: 2	Total Rooms:		Heating:	FORCED AIR	Date:	08/2022
SqFt:	1,617	Parking Type:		Cooling:		Amount:	\$205,000/est
Lot Size / Acres:	5,663/0.13	Pool:	No	Floor Covering:		Orig. List Date:	7/21/2022
Year Built / Eff:	1930 / 1930					DOM:	28
MLS Distance		0.46 mi	Estimated Value:	\$135,331	Tax Assessed V	alue / Year: \$44,	200 / 2022
		5527 Bucking	gham Ave, Detroit,	MI 48224		Property Type:	Single Family

	MLS	Distance:	0.47 mi	Estimated Value:	\$169,009	Tax Assessed Va	ılue / Year: \$26,	400 / 2022
	Year Built / Eff:	1928 / 1928					DOM:	187
	Lot Size / Acres:	4,792/0.11	Pool:	No	Floor Covering:		Orig. List Date:	5/12/2022
	SqFt:	1,680	Parking Type:		Cooling:	CENTRAL, FAN	I Amount:	\$165,000/est
	Beds: 4	Baths: 1	Total Rooms:		Heating:	FORCED AIR	Date:	11/2022
	APN: 21069811.						Status:	Sold
	coming soon		Occupancy:	Occupied				
	photo	0	Owner Status	:				
			Mailing Addre	ess:				
			Owner Name					

_5	<b>&gt;</b>	5301 Bishop S	t, Detroit, MI 482	24		Property Type:	Single Family
Photo	Not	Owner Name:	JARED GOLI	)			
Availa		Mailing Address	s: 2733 RIDGE	RD, WHITE LAKE, I	MI 48383		
Availa		Owner Status:	Owner Occup	pied			
			Occupied				
APN: 27060463.						Status:	Sold
Beds:	Baths: 1	Total Rooms:		Heating:	Forced air unit	Date:	11/18/2022
SqFt:	1,427	Parking Type:		Cooling:		Amount:	\$185,000
Lot Size / Acres:	4,792/0.11	Pool:	No	Floor Covering:		Orig. List Date:	
Year Built / Eff:	1931 / 1931					DOM:	
Public Record	Distance:	0 47 mi <b>E</b>	stimated Value:	\$112 436	Tax Assessed Va	alue / Year: \$31	200 / 2022



6001 Audubon Rd, Detroit, MI 48224-2601 (Single Family Residential) APN: 21072042.

 Beds:
 Baths:
 1.5
 Last Sale Date:
 1/13/2012

 SqFt:
 1,744
 Year Built/Eff:
 1951/1951
 Last Sale Price:
 \$2,379

 Lot Size/Acres:
 6,534/0.15
 Est. Value:
 \$125,170



Lot Size / Acres:

5221 Yorkshire Rd, Detroit, MI 48224 Property Type: Single Family

Owner Name: UNITED COMMUNITY HOUSING COALITION

Mailing Address: 2727 2ND AVE, DETROIT, MI 48201

Owner Status: Non-Owner Occupied

Occupancy: Occupied

APN: 21073374. Sold Status:

Beds: Baths: 1.5 Total Rooms: Heating: Hot Water Date: 10/18/2022 1,545 \$210,042 SqFt: Cooling: Amount:

Floor Covering:

Parking Type:

No Year Built / Eff: 1929 / 1929 DOM:

**Public Record** Distance: 0.50 mi Estimated Value: \$124,013 Tax Assessed Value / Year: \$37,200 / 2022



5,663/0.13

5274 Bishop St, Detroit, MI 48224

Property Type: Single Family

Orig. List Date:

Owner Name:

Pool:

Mailing Address:

Owner Status:

Occupancy: Occupied

APN: 21073577. Status: Sold 3 Baths: 3 Total Rooms: FORCED AIR 01/2023 Beds: Heating: Date: 1,790 \$210,900/est SqFt: Parking Type: Cooling: Amount: Lot Size / Acres: 4.792/0.11 Pool: Nο Floor Covering: Orig. List Date: 9/14/2022 Year Built / Eff: 1936 / 1936 DOM: 112

MLS Distance: 0.50 mi Estimated Value: \$211,157 Tax Assessed Value / Year: \$37,800 / 2022

30



4.356/0.1

Pool:

Distance: 0.51 mi

6200 Cadieux Rd, Detroit, MI 48224

Property Type: Dental Bldg

Orig. List Date:

Tax Assessed Value / Year: \$39,600 / 2022

HOME GP 2021 LLC Owner Name:

Mailing Address: 4984 CABOT ST, DETROIT, MI 48210

Owner Status: Non-Owner Occupied

Occupancy: Occupied

APN: 21075069. Status: Sold

11/11/2022 Beds: Baths: **Total Rooms:** Heating: Forced air unit Date:

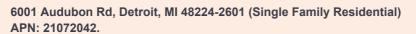
SqFt: 1,960 Parking Type: Cooling: Amount: \$122,000

Nο Year Built / Eff: DOM: 1957 / 1957

**Estimated Value:** 

Lot Size / Acres:

**Public Record** 



Beds: Baths: Last Sale Date: 1/13/2012 1.5 SqFt: Last Sale Price: \$2,379 1,744 Year Built/Eff: 1951/1951 Lot Size/Acres: 6,534/0.15 Est. Value: \$125,170

Floor Covering:



APN: 21072653.

APN: 21072932.

Updated: 5/31/2017

5801 Whittier St, Detroit, MI 48224



MLS Distance: 0.14 mi Estimated Value: \$57,255 Tax Assessed Value / Year: \$24,400 / 2022

6045 Kensington Ave, Detroit, MI 48224



photo coming soon

\_\_\_\_\_

Distance: 0.15 mi

MLS





Estimated Value: \$143,822







Tax Assessed Value / Year: \$44,500 / 2022



APN: 21070481.

Updated: 2/07/2016

14 of 15

Page:

MLS Distance: 0.32 mi Estimated Value: \$184,205 Tax Assessed Value / Year: \$24,300 / 2022



6001 Audubon Rd, Detroit, MI 48224-2601 (Single Family Residential) APN: 21072042.

 Beds:
 Baths:
 1.5
 Last Sale Date:
 1/13/2012

 SqFt:
 1,744
 Year Built/Eff:
 1951/1951
 Last Sale Price:
 \$2,379

 Lot Size/Acres:
 6,534/0.15
 Est. Value:
 \$125,170

18 12130 E Outer Dr, Detroit, MI 48224

APN: 21081147.



Public Record Distance: 0.35 mi Estimated Value: \$178,878 Tax Assessed Value / Year: \$28,000 / 2022

5520 Kensington Ave, Detroit, MI 48224

22

APN: 21072829.

Page:

15 of 15



MLS Distance: 0.37 mi Estimated Value: \$119,382 Tax Assessed Value / Year: \$34,800 / 2022



6001 Audubon Rd, Detroit, MI 48224-2601 (Single Family Residential) APN: 21072042.

 Beds:
 Baths:
 1.5
 Last Sale Date:
 1/13/2012

 SqFt:
 1,744
 Year Built/Eff:
 1951/1951
 Last Sale Price:
 \$2,379

 Lot Size/Acres:
 6,534/0.15
 Est. Value:
 \$125,170