
9901 Berkshire St, Detroit, MI 48224-2542

APN: 21069276. / County: Wayne 2/07/2023



Subject Property 9901 Berkshire St, Detroit, MI 48224-2542 Owner Name: TYRONE PATTERSON Mailing Address: 9901 BERKSHIRE ST, DETROIT, MI 48224-2542 Owner Status: Owner Occupied Length of Ownership: 224 **Current Occupancy:** Owner Occupied

Property Type:	Single Family Reside	Status:	Off Market		
Beds: null	Baths: 2.0	Heating:	Forced air unit	Distressed:	No
Total Rooms:		Cooling:		Short Sale:	No
SqFt:	2,212	Floor Coverings:		HOA/COA:	No
Lot Size/Acres:	4,356			Total Assd Val:	\$14,800
Year Built/Eff:	1928			Land Assd Val:	
Parking Type:					
Pool:		Assd Year:	2022		

Current Listing Status

Listing Status:

Listing Date:

Listing Price:

DOM:

Price Change Date:

Price Change Amount:

Price Change %:

Public Record Sales

Last Sale Date: 4/14/2004

Last Sale Price: \$83,000

Last Purchase Method: Cash

Prior Sale Date:

Prior Sale Price:

Prior Purchase Method:

MLS Sales

Last Sale Date:

Last Sale Price:

Last Listing Date:

Last DOM:

Prior Sale Date:

Prior Sale Price:

Prior Listing Date:

Prior DOM:

Search Criteria

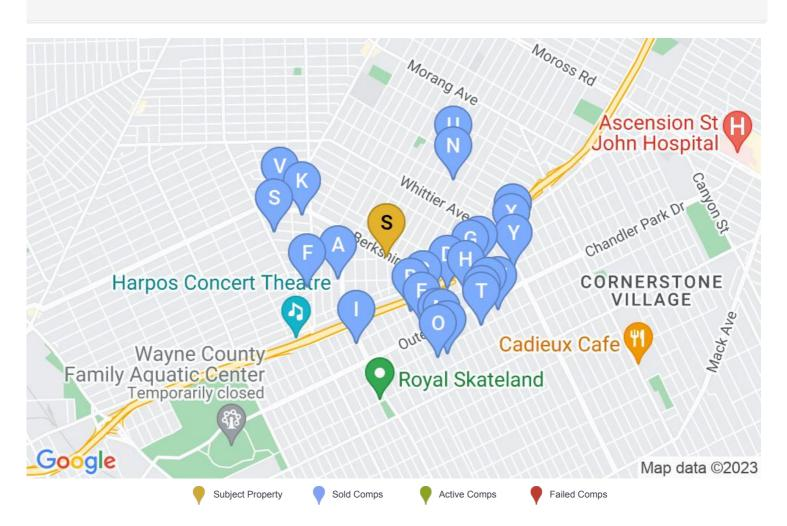
Data Set Public Record & MLS Sale Date >= 2/07/2022 Square Feet 1,770 - 2,654

Distance 1 Miles Status SOLD

Sold Comps	Subject	Low	High	Average
Sale Price	\$83,000	\$42,000	\$210,042	\$109,979
SqFt	2,212	1,790	2,632	2,090
Price/SqFt	\$37.52	\$18.6	\$106.9	\$54.2
Bedrooms	-	1	7	4
Baths	2	1	2	2
Lot Size/Acres	4,356/0.1	3,920/0.09	7,841/0.18	5,450/0.125
Year Built	1928	1925	1960	1933
Distance from Subject	-	0.32	0.99	0.706

On Market Comps	Subject	Low	High	Average

Failed Comps	Subject	Low	High	Average



APN: 21069276. / County: Wayne

	Source	Address	Status	Date	Amount	SqFt	PPSqFt.	Beds	Bath	Year Built	Distance
	MLS	10360 E Outer Dr	Sold	03/2022	\$95,000/est	1,790	\$53.07	3	1	1938	0.32 mi
3	Public Record	5910 Nottingham Rd	Sold	10/18/2022	\$210,042	1,979	\$106.14		1.5	1951	0.35 mi
	Public Record	5919 Balfour Rd	Sold	8/31/2022	\$120,000	1,924	\$62.37		1.5	1940	0.35 mi
D)	Public Record	5935 Buckingham Ave	Sold	10/06/2022	\$43,324	2,143	\$20.22		2	1936	0.41 mi
3	Public Record	5731 Somerset Ave	Sold	10/26/2022	\$50,000	2,516	\$19.87	4	2	1929	0.46 mi
3	MLS	14460 Wade St	Sold	07/2022	\$65,700/est	2,149	\$30.57	3	2	1960	0.51 mi
G	Public Record	5961 Bedford St	Sold	6/03/2022	\$147,000	1,800	\$81.67	5	2	1929	0.51 mi
D	MLS	5790 Haverhill St	Sold	08/2022	\$72,120/est	2,140	\$33.7	4	2	1929	0.52 mi
D	MLS	10784 E Outer Dr	Sold	09/2022	\$64,000/est	2,284	\$28.02	3	2	1936	0.55 mi
J	Public Record	5959 Three Mile Dr	Sold	5/25/2022	\$50,000	2,122	\$23.56	4	1	1928	0.55 mi
()	Public Record	9770 E Outer Dr	Sold	9/23/2022	\$42,000	2,258	\$18.6	4	2	1930	0.57 mi
•	Public Record	5534 Somerset Ave	Sold	3/03/2022	\$97,000	1,804	\$53.77	4	2	1940	0.58 mi
И	Public Record	5519 Balfour Rd	Sold	6/14/2022	\$172,000	1,864	\$92.27	5	2	1936	0.60 mi
V	MLS	10448 Somerset Ave	Sold	03/2022	\$130,230/est	1,843	\$70.66	4	2.5	1938	0.61 mi
	Public Record	5275 Somerset Ave	Sold	7/28/2022	\$130,000	1,966	\$66.12	4	2	1927	0.67 mi
2	Public Record	5535 Devonshire Rd	Sold	5/17/2022	\$65,000	2,266	\$28.68	4	2	1938	0.68 mi
Q	MLS	5267 Balfour Rd	Sold	12/2022	\$158,230/est	1,850	\$85.53	5	2	1928	0.68 mi
?	MLS	5569 Bedford St	Sold	10/2022	\$132,260/est	2,092	\$63.22		2	1930	0.68 mi
3	Public Record	14432 Wilshire Dr	Sold	4/28/2022	\$54,000	1,948	\$27.72		1.5	1929	0.69 mi
D	Public Record	5500 Haverhill St	Sold	2/10/2022	\$115,903	1,844	\$62.85		1.5	1929	0.69 mi
D	Public Record	10706 Nottingham Rd	Sold	11/23/2022	\$135,000	2,008	\$67.23	3	2	1946	0.71 mi
V	MLS	14772 Rosemary St	Sold	09/2022	\$90,000/est	2,632	\$34.19	3	2	1929	0.72 mi
N	MLS	5541 Three Mile Dr	Sold	07/2022	\$194,900/est	1,876	\$103.89	3	1	1931	0.73 mi
X	Public Record	5998 Whittier St	Sold	6/01/2022	\$65,000	2,575	\$25.24	2	2	1936	0.74 mi
7	Public Record	5801 Whittier St	Sold	7/29/2022	\$125,000	1,814	\$68.91	5	2	1940	0.76 mi
2	Public Record	6045 Kensington Ave	Sold	9/30/2022	\$128,000	1,961	\$65.27	7	2	1929	0.76 mi



9901 Berkshire St, Detroit, MI 48224-2542 (Single Family Residential)

APN: 21069276.

Beds: Baths: Last Sale Date: 4/14/2004 1928/1928 Year Built/Eff: Last Sale Price: SqFt: 2,212 \$83,000 Lot Size/Acres: 4,356/0.1 Est. Value: \$44,159

Year Built / Eff: 1938 / 1938 MLS Distance		0.32 mi	Estimated Value:	\$52,829	Tax Assessed V	alue / Year: \$22,	800 / 2022
						DOM:	36
Lot Size / Acres:	5,663/0.13	Pool:	No	Floor Covering:		Orig. List Date:	2/15/2022
SqFt:	1,790	Parking Type:		Cooling:	ATTIC FAN,	Amount:	\$95,000/est
Beds: 3	Baths: 1	Total Rooms:		Heating:	FORCED AIR	Date:	03/2022
APN: 21081057.						Status:	Sold
coming	soon	Occupancy:	Occupied				
photo		Owner Status:					
		Mailing Address:					
		Owner Name:					
		10360 E Oute	r Dr, Detroit, MI 48	Property Type:	Single Family		

5910 Nottingham Rd, Detroit, MI 48224 Property Type: Single Family

Owner Name: UNITED COMMUNITY HOUSING COALITION

Mailing Address: 2727 2ND AVE, DETROIT, MI 48201

Owner Status: Non-Owner Occupied

Occupancy: Occupied

APN: 21066500. Status: Sold Baths: 1.5 **Total Rooms:** Forced air unit Date: 10/18/2022 Beds: Heating: SqFt: 1,979 \$210,042 Parking Type: Cooling: Amount: Lot Size / Acres: 5.227/0.12 Pool: No Floor Covering: Orig. List Date: Year Built / Eff: 1951 / 1951 DOM:

Public Record Distance: 0.35 mi Estimated Value: \$69,665 Tax Assessed Value / Year: \$30,800 / 2022

Photo Not Available

5919 Balfour Rd, Detroit, MI 48224 Property Type: Single Family

Owner Name: PINKY AND THE BRAIN TRUST

Mailing Address: 3730 ROSE AVE, LONG BEACH, CA 90807

Owner Status: Non-Owner Occupied

Occupancy: Occupied

APN: 21068718. Status: Sold 8/31/2022 Beds: Baths: 1.5 Total Rooms: Heating: Forced air unit Date: SqFt: 1,924 Parking Type: Cooling: Amount: \$120,000 Lot Size / Acres: 6.098/0.14 Pool: Nο Floor Covering: Orig. List Date: Year Built / Eff: 1940 / 1940 DOM:

Public Record Distance: 0.35 mi Estimated Value: \$69,665 Tax Assessed Value / Year: \$30,800 / 2022



9901 Berkshire St, Detroit, MI 48224-2542 (Single Family Residential) APN: 21069276.

 Beds:
 Baths:
 2
 Last Sale Date:
 4/14/2004

 SqFt:
 2,212
 Year Built/Eff:
 1928/1928
 Last Sale Price:
 \$83,000

 Lot Size/Acres:
 4,356/0.1
 Est. Value:
 \$44,159

5935 Buckingham Ave, Detroit, MI 48224 Property Type: Single Family

Owner Name: R/B PORTFOLIO I LLC

Mailing Address: 2222 W GRAND RIVER AVE, OKEMOS, MI 48864

Owner Status: Non-Owner Occupied

Occupancy: Vacant

APN: 21069781-2 Sold Status:

Beds: Baths: 2 Total Rooms: Heating: Hot Water Date: 10/06/2022

2,143 \$43,324 SqFt: Parking Type: Cooling: Amount:

Lot Size / Acres: 7,841/0.18 Pool: No Floor Covering: Orig. List Date:

Year Built / Eff: 1936 / 1936 DOM:

Public Record Distance: 0.41 mi Estimated Value: \$69,933 Tax Assessed Value / Year: \$31,700 / 2022

Photo Not Available

5731 Somerset Ave, Detroit, MI 48224 Property Type: Single Family

Owner Name: DRM PROPERTY INVESTMENTS LLC

15321 SPRENGER AVE Mailing Address:

Owner Status: Owner Occupied

Occupancy: Occupied

APN: 21067478.001 Status: Sold Baths: 2 Total Rooms: **STEAM** 10/26/2022 Beds: Heating: Date: 2,516 SEPERATE \$50,000 SqFt: Parking Type: Cooling: Amount: Lot Size / Acres 6.098/0.14 Pool: Nο Floor Covering: Orig. List Date:

Year Built / Eff: 1929 / 1929 DOM:

Public Record Distance: 0.46 mi Estimated Value: \$85,186 Tax Assessed Value / Year: \$33,500 / 2022

photo

14460 Wade St, Detroit, MI 48213 Property Type: Single Family

Owner Name:

Mailing Address:

Owner Status:

coming soon Occupancy: Occupied

APN: 21006007.002L Status: Sold 07/2022 Beds: Baths: 2 Total Rooms: Heating: FORCED AIR Date:

SqFt: 2,149 Parking Type: Cooling: Amount: \$65,700/est Orig. List Date: 5/03/2022 Lot Size / Acres: 6.970/0.16 Pool: Nο Floor Covering:

Year Built / Eff: 1960 / 1960 DOM: 71

MLS Distance: 0.51 mi Estimated Value: \$51,902 Tax Assessed Value / Year: \$28,200 / 2022



9901 Berkshire St, Detroit, MI 48224-2542 (Single Family Residential) APN: 21069276.

Baths: Last Sale Date: 4/14/2004 Beds: SqFt: 2,212 Last Sale Price: Year Built/Eff: 1928/1928 \$83,000

Lot Size/Acres: 4,356/0.1 Est. Value: \$44,159

7								
			5961 Bedford St,	Detroit, MI 482	24		Property Type:	Single Family
	Photo	Not	Owner Name:	2020 CHEUNO	G-MA REVOCABLE	TRUST		
	Availa		Mailing Address:	1713 TERRAC	E DR, BELMONT,	CA 94002		
	Availa	Die	Owner Status:	Non-Owner O	ccupied			
			Occupancy:	Vacant				
	APN: 21070901.						Status:	Sold
	Beds: 5	Baths: 2	Total Rooms:		Heating:	FORCED AIR	Date:	6/03/2022
	SqFt:	1,800	Parking Type:		Cooling:		Amount:	\$147,000
	Lot Size / Acres:	6,970/0.16	Pool:	No	Floor Covering:		Orig. List Date:	
	Year Built / Eff:	1929 / 1929					DOM:	
	Public Record	Distance	: 0.51 mi Est i	imated Value:	\$77,381	Tax Assessed Va	alue / Year: \$31,	600 / 2022
			5790 Haverhill St	, Detroit, MI 482	224		Property Type:	Single Family
			Owner Name:					
	phot	0	Owner Status:					
	coming		Occupancy:	Vacant				
	APN: 21070090.						Status:	Sold
	Beds: 4	Baths: 2	Total Rooms:		Heating:	Forced air unit	Date:	08/2022
	SqFt:	2,140	Parking Type:		Cooling:		Amount:	\$72,120/est
	Lot Size / Acres:		Death	No	Floor Covering:		Orig. List Date:	1/14/2022
	Lot Size / Acres.	4,792/0.11	Pool:	140	r loor covering.		Olig. List Date.	1/14/2022
	Year Built / Eff:	4,792/0.11 1929 / 1929	P00I:	140	rioor covering.		DOM:	209
		1929 / 1929		imated Value:		Tax Assessed Va	DOM:	209
	Year Built / Eff:	1929 / 1929		imated Value:	\$72,878	Tax Assessed Va	DOM:	209 600 / 2022
	Year Built / Eff:	1929 / 1929	: 0.52 mi Est i	imated Value:	\$72,878	Tax Assessed Va	DOM: alue / Year: \$27,	209 600 / 2022
	Year Built / Eff:	1929 / 1929	: 0.52 mi Esti	imated Value:	\$72,878	Tax Assessed Va	DOM: alue / Year: \$27,	209 600 / 2022
	Year Built / Eff: MLS	1929 / 1929 Distance	: 0.52 mi Esti 10784 E Outer Dr Owner Name:	imated Value:	\$72,878	Tax Assessed Va	DOM: alue / Year: \$27,	209 600 / 2022
	Year Built / Eff:	1929 / 1929 Distance	: 0.52 mi Esti 10784 E Outer Dr Owner Name: Mailing Address:	imated Value:	\$72,878	Tax Assessed Va	DOM: alue / Year: \$27,	209 600 / 2022
	Year Built / Eff: MLS phot	1929 / 1929 Distance	: 0.52 mi Esti 10784 E Outer Dr Owner Name: Mailing Address: Owner Status:	imated Value:	\$72,878	Tax Assessed Va	DOM: alue / Year: \$27,	209 600 / 2022
	Year Built / Eff: MLS photocoming	1929 / 1929 Distance	: 0.52 mi Esti 10784 E Outer Dr Owner Name: Mailing Address: Owner Status:	imated Value:	\$72,878	Tax Assessed Va	DOM: alue / Year: \$27, Property Type:	209 600 / 2022 Single Family



Lot Size / Acres:

Year Built / Eff:

MLS

3,920/0.09

1936 / 1936

Pool:

Distance: 0.55 mi

9901 Berkshire St, Detroit, MI 48224-2542 (Single Family Residential) APN: 21069276.

Estimated Value: \$69,194

No

 Beds:
 Baths:
 2
 Last Sale Date:
 4/14/2004

 SqFt:
 2,212
 Year Built/Eff:
 1928/1928
 Last Sale Price:
 \$83,000

 Lot Size/Acres:
 4,356/0.1
 Est. Value:
 \$44,159

Floor Covering:

Orig. List Date: 7/17/2022

62

DOM:

Tax Assessed Value / Year: \$13,000 / 2022

5959 Three Mile Dr, Detroit, MI 48224 Property Type: Single Family

Owner Name: LUDWIG VAN LLC

Mailing Address: 2051 W DAVISON, DETROIT, MI 48238

Owner Status: Non-Owner Occupied

Occupancy: Vacant

APN: 21071220. Status: Sold

Beds: Baths: 1 Total Rooms: Heating: **HOT WATER** Date: 5/25/2022 FAN COOLING Amount: \$50,000 SqFt: 2.122 Parking Type: Cooling:

Lot Size / Acres: 7,841/0.18 Pool: No Floor Covering: Orig. List Date:

Year Built / Eff: 1928 / 1928 DOM:

Public Record Distance: 0.55 mi Estimated Value: \$222,646 Tax Assessed Value / Year: \$36,900 / 2022



9770 E Outer Dr. Detroit, MI 48213 Property Type: Single Family

BRUCE THOMPSON Owner Name:

52725 WEATHERVANE DR, CHESTERFIELD, MI 48047 Mailing Address:

Owner Status: Non-Owner Occupied

Occupancy: Occupied

APN: 21081001. Status: Sold Total Rooms: **HOT WATER** Date:

Baths: 2 9/23/2022 Beds: Heating: 2,258 \$42,000 SqFt: Parking Type: Cooling: Amount:

Lot Size / Acres 5.227/0.12 Pool: Nο Floor Covering: Orig. List Date:

Year Built / Eff: 1930 / 1930 DOM:

Public Record Distance: 0.57 mi Estimated Value: \$59,710 Tax Assessed Value / Year: \$16,800 / 2022



5.227/0.12

Pool:

5534 Somerset Ave, Detroit, MI 48224 Property Type: Single Family

MI 5534 SOMERSET LLC Owner Name:

3225 MCLEOD DR, LAS VEGAS, NV 89121 Mailing Address:

Owner Status: Non-Owner Occupied

Occupancy: Occupied

APN: 21067134. Status: Sold

3/03/2022 Beds: Baths: 2 **Total Rooms:** Heating: FORCED AIR Date:

SqFt: 1,804 Parking Type: Cooling: Amount: \$97,000

Nο Year Built / Eff: 1940 / 1940 DOM:

Public Record Distance: 0.58 mi Estimated Value: \$69,247 Tax Assessed Value / Year: \$29,400 / 2022



Lot Size / Acres:

9901 Berkshire St, Detroit, MI 48224-2542 (Single Family Residential) APN: 21069276.

Baths: Last Sale Date: 4/14/2004 Beds: SqFt: 2,212 Last Sale Price: Year Built/Eff: 1928/1928 \$83,000

Lot Size/Acres: 4,356/0.1 Est. Value: \$44,159

Floor Covering:

Page:

Orig. List Date:



5519 Balfour Rd, Detroit, MI 48224 Property Type: Single Family

Owner Name: **COURTNEY STAMPS**

Mailing Address: 4130 ALTER RD, DETROIT, MI 48215

Owner Status: Non-Owner Occupied

Occupancy: Occupied

APN: 21068746. Status: Sold

Beds: 5 Baths: 2 Total Rooms: Heating: FORCED AIR Date: 6/14/2022 1,864 \$172,000 SqFt: Parking Type: Cooling: Amount:

Lot Size / Acres: 5,663/0.13 Pool: No Floor Covering: Orig. List Date:

Year Built / Eff: 1936 / 1936 DOM:

Public Record Distance: 0.60 mi Estimated Value: \$163,088 Tax Assessed Value / Year: \$24,100 / 2022



10448 Somerset Ave, Detroit, MI 48224

Property Type: Single Family

Property Type: Single Family

Owner Name:

Mailing Address:

Owner Status:

Occupancy: Occupied

APN: 21067243. Status: Sold Baths: 2.5 **Total Rooms:** Forced air unit 03/2022 Beds: Heating: Date: 1,843 Ventilation SqFt: Parking Type: Cooling: Amount: \$130,230/est Lot Size / Acres: 5,227/0.12 Pool: Nο Floor Covering: Orig. List Date: 1/07/2022 Year Built / Eff: 1938 / 1938 DOM: 83

MLS Distance: 0.61 mi Estimated Value: \$67,537 Tax Assessed Value / Year: \$30,500 / 2022



5275 Somerset Ave, Detroit, MI 48224

Owner Name: JASSMYNE ALI

Mailing Address: 530 N ROCHESTER RD #11, CLAWSON, MI 48017

Owner Status: Non-Owner Occupied

Occupancy: Occupied

APN: 21067498. Status: Sold

7/28/2022 Beds: Baths: 2 **Total Rooms:** Heating: FORCED AIR Date: SqFt: 1,966 Parking Type: Cooling: Amount: \$130,000

Lot Size / Acres: 4.792/0.11 Pool: Nο Floor Covering: Orig. List Date:

Year Built / Eff: 1927 / 1927 DOM:

Public Record Distance: 0.67 mi Estimated Value: \$67,574 Tax Assessed Value / Year: \$23,800 / 2022



9901 Berkshire St, Detroit, MI 48224-2542 (Single Family Residential) APN: 21069276.

Baths: Last Sale Date: Beds:

4/14/2004 SqFt: Last Sale Price: 2,212 Year Built/Eff: 1928/1928 \$83,000 Lot Size/Acres: 4,356/0.1 Est. Value: \$44,159

Tax Assessed Value / Year: \$14,800 / 2022

6	5535 Devonshire	e Rd, Detroit, M	I 48224		Property Type:	Single Family		
Photo Not	Owner Name:	SFR3-070 LL	С					
Available	Mailing Address:	228 PARK A	/E S, NEW YORK, N	NY 10003				
Available	Owner Status:	Non-Owner C	Non-Owner Occupied					
	Occupancy:	Occupied						
APN: 21070570.					Status:	Sold		
Beds: 4 Baths: 2	Total Rooms:		Heating:	FORCED AIR	Date:	5/17/2022		
SqFt: 2,266	Parking Type:		Cooling:	CENTRAL	Amount:	\$65,000		
Lot Size / Acres: 4,792/0.11	Pool:	No	Floor Covering:		Orig. List Date:			
Year Built / Eff: 1938 / 1938					DOM:			
Public Record Distance	: 0.68 mi Es	timated Value:	\$173,688	Tax Assessed Va	alue / Year: \$35,	300 / 2022		

17			5267 Balfour Rd,	Detroit, MI 4822	4		Property Type:	Single Family	
			Owner Name:						
		4	Mailing Address:						
	photo		Owner Status:						
	coming	soon	Occupancy:	Vacant					
	APN: 21068755.						Status:	Sold	
	Beds: 5	Baths: 2	Total Rooms:		Heating:	Forced air unit	Date:	12/2022	
	SqFt:	1,850	Parking Type:		Cooling:	Ventilation	Amount:	\$158,230/est	
	Lot Size / Acres:	5,663/0.13	Pool:	No	Floor Covering:		Orig. List Date:	8/16/2022	
	Year Built / Eff:	1928 / 1928					DOM:	128	

Estimated Value: \$153,660

18			5569 Bedford	d St, Detroit, MI 48	224		Property Type:	Single Family	
	NO		Owner Name	:					
		4	Mailing Addre	ess:					
	photo		Owner Status:						
	comings	oon	Occupancy:	Vacant					
	APN: 21070928.						Status:	Sold	
	Beds:	Baths: 2	Total Rooms:		Heating:	Forced air unit	Date:	10/2022	
	SqFt:	2,092	Parking Type	:	Cooling:		Amount:	\$132,260/est	
	Lot Size / Acres:	4,792/0.11	Pool:	No	Floor Covering:		Orig. List Date:	9/08/2022	
	Year Built / Eff: 1930 / 1930						DOM:	29	
	MLS	Distance:	0.68 mi	Estimated Value:	\$121,660	Tax Assessed Va	alue / Year: \$33,	000 / 2022	



MLS

Distance: 0.68 mi

9901 Berkshire St, Detroit, MI 48224-2542 (Single Family Residential) APN: 21069276.

 Beds:
 Baths:
 2
 Last Sale Date:
 4/14/2004

 SqFt:
 2,212
 Year Built/Eff:
 1928/1928
 Last Sale Price:
 \$83,000

 Lot Size/Acres:
 4,356/0.1
 Est. Value:
 \$44,159

14432 Wilshire Dr, Detroit, MI 48213 Property Type: Single Family

Owner Name: SERIES 142 A SERIES OF REALTOKEN LLC

Mailing Address: 980 N FEDERAL HWY #110, BOCA RATON, FL 33432

Owner Status: Non-Owner Occupied

Occupancy: Occupied

APN: 21008331. Sold Status: Beds: Baths: 1.5 Total Rooms: Forced air unit Date: 4/28/2022 Heating:

1,948 \$54,000 SqFt: Parking Type: Cooling: Amount:

Lot Size / Acres: 3,920/0.09 Pool: No Floor Covering: Orig. List Date:

Year Built / Eff: 1929 / 1929 DOM:

Public Record Distance: 0.69 mi Estimated Value: \$41,495 Tax Assessed Value / Year: \$14,500 / 2022

20 Photo Not

Available

5500 Haverhill St, Detroit, MI 48224 Property Type: Single Family

Owner Name: **EQUITY TRUST CO CUSTODIAN**

39533 WOODWARD AVE #200, BLOOMFIELD HILLS, MI 48304 Mailing Address:

Owner Status: Owner Occupied

Occupancy: Occupied

APN: 21070066. Status: Sold Baths: 1.5 Total Rooms: Hot Water 2/10/2022 Beds: Heating: Date: 1,844 SqFt: Parking Type: Cooling: Amount: \$115,903

Lot Size / Acres 4.792/0.11 Pool: Nο Floor Covering: Orig. List Date:

Year Built / Eff: 1929 / 1929 DOM:

Public Record Distance: 0.69 mi Estimated Value: \$69,187 Tax Assessed Value / Year: \$29,200 / 2022



4.792/0.11

10706 Nottingham Rd, Detroit, MI 48224 Property Type: Single Family

MANESIA FULTON Owner Name:

Mailing Address: 11373 WHITEHILL ST, DETROIT, MI 48224

Owner Status: Owner Occupied

Occupancy: Occupied

APN: 21066608-9 Status: Sold

11/23/2022 Beds: Baths: 2 **Total Rooms:** Heating: FORCED AIR Date:

SqFt: 2,008 Parking Type: Cooling: Amount: \$135,000

Nο DOM: Year Built / Eff: 1946 / 1946

Public Record Distance: 0.71 mi Estimated Value: \$133,330 Tax Assessed Value / Year: \$32,300 / 2022

Lot Size / Acres:

9901 Berkshire St, Detroit, MI 48224-2542 (Single Family Residential) APN: 21069276.

Baths: Beds:

Last Sale Date: 4/14/2004 SqFt: Last Sale Price: 2,212 Year Built/Eff: 1928/1928 \$83,000 Lot Size/Acres: 4,356/0.1 Est. Value: \$44,159

Floor Covering:

Pool:

Page:

Orig. List Date:

Tax Assessed Value / Year: \$29,700 / 2022

Tax Assessed Value / Year: \$47,800 / 2022

Property Type: Single Family

MLS Distanc		Distance:	0.72 mi	Estimated Value:	\$83.877	Tax Assessed Va	llue / Year: \$20.	900 / 2022
Year Bui	It / Eff:	1929 / 1929					DOM:	177
Lot Size	/ Acres:	3,920/0.09	Pool:	No	Floor Covering:		Orig. List Date:	4/03/2022
SqFt:		2,632	Parking Type:		Cooling:	FAN COOLING	Amount:	\$90,000/est
Beds:	3	Baths: 2	Total Rooms:		Heating:	FORCED AIR	Date:	09/2022
APN: 21	009435.						Status:	Sold
CO	mings	soon	Occupancy:	Occupied				
photo		Owner Status:						
			Mailing Addre	ss:				
	TO		Owner Name:					
0			14772 Rosen	nary St, Detroit, MI	Property Type:	Single Family		

5541 Three Mile Dr, Detroit, MI 48224 Property Type: Single Family Owner Name: Mailing Address: Owner Status: photo coming soon Occupancy: Occupied APN: 21071244. Status: Sold Total Rooms: 07/2022 Beds: 3 Baths: 1 Heating: FORCED AIR Date: SqFt: 1,876 Parking Type: Cooling: WINDOW UNIT Amount: \$194,900/est Lot Size / Acres: 4,792/0.11 Pool: No Floor Covering: Orig. List Date: 5/24/2022 Year Built / Eff: 1931 / 1931 DOM: 65

Estimated Value: \$155,055

5998 Whittier St. Detroit MI 48224

24			5990 Willlier St,	Detroit, Wii 46222	•		Property Type.	Single Family	
	Photo I	Not	Owner Name:	REDEEM DETR	ROIT 1 LLC				
	Available		Mailing Address:	11111 WHITTIER ST, DETROIT, MI 48224					
			Owner Status:	Non-Owner Occupied					
				Vacant					
	APN: 21072202.						Status:	Sold	
	Beds: 2	Baths: 2	Total Rooms:		Heating:	FORCED AIR	Date:	6/01/2022	
	SqFt:	2,575	Parking Type:		Cooling:	FAN COOLING	Amount:	\$65,000	
	Lot Size / Acres:	Lot Size / Acres: 6,534/0.15		No	Floor Covering:		Orig. List Date:		
	Year Built / Eff:	1936 / 1936					DOM:		



Public Record

MLS

Distance: 0.73 mi

Distance: 0.74 mi

9901 Berkshire St, Detroit, MI 48224-2542 (Single Family Residential) APN: 21069276.

Estimated Value: \$103,140

 Beds:
 Baths:
 2
 Last Sale Date:
 4/14/2004

 SqFt:
 2,212
 Year Built/Eff:
 1928/1928
 Last Sale Price:
 \$83,000

 Lot Size/Acres:
 4,356/0.1
 Est. Value:
 \$44,159

Property Type: Single Family

Photo Not Available

5801 Whittier St, Detroit, MI 48224

Owner Name: SHAWNDRIA RANDALL

Mailing Address: 5801 WHITTIER ST, DETROIT, MI 48224

Owner Status: Owner Occupied

Occupancy: Occupied

APN: 21072653. Status: Sold

Beds: 5 Baths: 2 Total Rooms: Heating: Forced air unit Date: 7/29/2022 1,814 \$125,000 SqFt: Parking Type: Cooling: Amount:

Lot Size / Acres: 6,534/0.15 Pool: No Floor Covering: Orig. List Date:

Year Built / Eff: 1940 / 1940 DOM:

Public Record Estimated Value: \$57,235 Tax Assessed Value / Year: \$24,400 / 2022 Distance: 0.76 mi

26



6.534/0.15

6045 Kensington Ave, Detroit, MI 48224 Property Type: Single Family

CARMEN COCHRAN Owner Name:

4716 TRUMBULL ST, DETROIT, MI 48208 Mailing Address:

Owner Status: Non-Owner Occupied

Occupancy: Occupied

APN: 21072932. Status: Sold Baths: 2 Total Rooms: **FORCED AIR** 9/30/2022 Beds: Heating: Date: \$128,000 SqFt: 1,961 Parking Type: Cooling: Amount:

Floor Covering:

Nο Year Built / Eff: 1929 / 1929 DOM:

Public Record Distance: 0.76 mi Estimated Value: \$143,877 Tax Assessed Value / Year: \$44,500 / 2022



Lot Size / Acres

5117 Berkshire St, Detroit, MI 48224

Property Type: Single Family

Orig. List Date:

Owner Name:

Pool:

Mailing Address:

Owner Status:

Occupancy: Occupied

APN: 21069336. Status: Sold 03/2022 Beds: Baths: 1 Total Rooms: Heating: FORCED AIR Date:

SqFt: 1,870 Parking Type: Cooling: **CEILING FAN** Amount: \$199,900/est

Orig. List Date: 9/24/2021 Lot Size / Acres: 4.792/0.11 Pool: Nο Floor Covering:

Year Built / Eff: 1928 / 1928 DOM: 175

MLS Distance: 0.78 mi Estimated Value: \$189,093 Tax Assessed Value / Year: \$17,300 / 2022



9901 Berkshire St, Detroit, MI 48224-2542 (Single Family Residential) APN: 21069276.

Baths: Last Sale Date: 4/14/2004 Beds: SqFt: 2,212 Last Sale Price: Year Built/Eff: 1928/1928 \$83,000

Lot Size/Acres: 4,356/0.1 Est. Value: \$44,159

5074 Balfour Rd, Detroit, MI 48224 Property Type: Single Family Owner Name: Mailing Address: Owner Status: photo coming soon Occupancy: Occupied APN: 21067701. Status: Sold Beds: Baths: 2 Total Rooms: Heating: FORCED AIR Date: 08/2022 2,266 CEILING FANS Amount: SqFt: Parking Type: Cooling: Lot Size / Acres: 5,227/0.12 Pool: No Floor Covering: Orig. List Date: 5/26/2022 Year Built / Eff: 1928 / 1928 DOM: MLS Distance: 0.80 mi Estimated Value: \$71,427 Tax Assessed Value / Year: \$36,700 / 2022

Photo Not Available

5307 Courville St, Detroit, MI 48224

Property Type: Single Family

Owner Name: **ERIK WILD**

8707 FOREST CT, WARREN, MI 48093 Mailing Address:

Owner Status: Non-Owner Occupied

Occupancy: Vacant

APN: 21071679. Status: Sold Baths: 2 Total Rooms: **FORCED AIR** 2/15/2022 Beds: Heating: Date: 2,563 CENTRAL \$165,000 SqFt: Parking Type: Cooling: Amount: Lot Size / Acres 4,792/0.11 Pool: Nο Floor Covering: Orig. List Date: Year Built / Eff: 1928 / 1928 DOM:

Public Record Distance: 0.82 mi Estimated Value: \$155,461 Tax Assessed Value / Year: \$15,600 / 2022



5114 Haverhill St, Detroit, MI 48224

Property Type: Single Family

Owner Name:

Mailing Address:

Owner Status:

Occupancy: Occupied

coming soon APN: 21070050. Status: Sold Beds: Baths: 2.5 **Total Rooms:** Heating: Gas Date: 01/2023 SqFt: 2,608 Parking Type: Cooling: Amount: \$150,160/est Orig. List Date: 9/28/2022 Lot Size / Acres: 5.227/0.12 Pool: Nο Floor Covering: Year Built / Eff: 1931 / 1931 DOM: 104 **MLS**

Distance: 0.82 mi

Estimated Value: \$173,097

Tax Assessed Value / Year: \$32,600 / 2022



9901 Berkshire St, Detroit, MI 48224-2542 (Single Family Residential) APN: 21069276.

Beds:

2,212

Baths: Year Built/Eff:

1928/1928

Last Sale Date:

4/14/2004 \$83,000

Page:

Lot Size/Acres: 4,356/0.1

SqFt:

Last Sale Price: Est. Value: \$44,159

14239 Chandler Park Dr, Detroit, MI 48213 Property Type: Single Family

Owner Name: **BRUCE THOMPSON**

Mailing Address: 14239 CHANDLER PARK DR, DETROIT, MI 48213

Owner Status: Owner Occupied

Occupancy: Occupied

APN: 21009332. Status: Sold

Beds: 2 Baths: 2 Total Rooms: Heating: FORCED AIR Date: 9/19/2022 2,195 FAN COOLING Amount: \$62,500 SqFt: Parking Type: Cooling:

Lot Size / Acres: 7,841/0.18 Pool: No Floor Covering: Orig. List Date:

Year Built / Eff: 1941 / 1941 DOM:

Public Record Distance: 0.82 mi Estimated Value: \$72,250 Tax Assessed Value / Year: \$21,000 / 2022

Photo Not Available

5936 Kensington Ave, Detroit, MI 48224 Property Type: Single Family

Owner Name: **BLUE TURTLE PROPERTIES LLC**

656 LAKEWOOD ST, DETROIT, MI 48215 Mailing Address:

Owner Status: Non-Owner Occupied

Occupancy: Vacant

APN: 21072853. Status: Sold Baths: 2.5 Total Rooms: Hot Water 9/09/2022 Beds: Heating: Date: 2,318 \$45,000 SqFt: Parking Type: Cooling: Amount: Lot Size / Acres 5.663/0.13 Pool: Nο Floor Covering: Orig. List Date:

Year Built / Eff: 1929 / 1929 DOM:

Public Record Distance: 0.83 mi Estimated Value: \$152,327 Tax Assessed Value / Year: \$58,100 / 2022



5900 Kensington Ave, Detroit, MI 48224

Property Type: Single Family

Owner Name:

Mailing Address:

Owner Status:

coming soon Occupancy: Occupied

APN: 21072849. Sold Status: 09/2022 Beds: Baths: 2 Total Rooms: Heating: FORCED AIR Date:

SqFt: 2,050 Parking Type: Cooling: Amount: \$158,200/est

Orig. List Date: 7/05/2022 Lot Size / Acres: 5.663/0.13 Pool: Nο Floor Covering:

Year Built / Eff: 1931 / 1931 DOM: 77

MLS Distance: 0.84 mi Estimated Value: \$154,397 Tax Assessed Value / Year: \$38,100 / 2022



9901 Berkshire St, Detroit, MI 48224-2542 (Single Family Residential) APN: 21069276.

Baths: Last Sale Date: 4/14/2004 Beds: SqFt: 2,212 Last Sale Price: Year Built/Eff: 1928/1928 \$83,000

Lot Size/Acres: 4,356/0.1 Est. Value: \$44,159

Orig. List Date:

Orig. List Date:

Property Type: Single Family

Photo Not Available

Lot Size / Acres:

5261 Courville St, Detroit, MI 48224

Owner Name: REMYNIKO LIMITED PARTNERSHIP

Mailing Address: 43260 GARFIELD RD #280, CLINTON TOWNSHIP, MI 48038

Floor Covering:

Owner Status: Non-Owner Occupied

Occupancy: Occupied

APN: 21071685. Status: Sold

Beds: Baths: 2 Total Rooms: Heating: FORCED AIR Date: 11/18/2022

2,186 \$169,000 SqFt: Parking Type: Cooling: Amount:

No Year Built / Eff: 1928 / 1928 DOM:

Public Record Distance: 0.86 mi Estimated Value: \$121,446 Tax Assessed Value / Year: \$32,400 / 2022

35



4,792/0.11

Pool:

6120 Yorkshire Rd, Detroit, MI 48224 Property Type: Single Family

RIVIERE HOLDINGS LLC Owner Name:

2222 W GRAND RIVER AVE, OKEMOS, MI 48864 Mailing Address:

Owner Status: Owner Occupied

Occupancy: Occupied

APN: 21073246. Status: Sold Baths: 1.5 Total Rooms: 5/14/2022 Beds: Heating: Forced air unit Date:

SqFt: 1,979 Parking Type: Cooling: Amount: \$78,500

Lot Size / Acres 4.792/0.11 Pool: Nο Floor Covering: Orig. List Date:

Year Built / Eff: 1929 / 1929 DOM:

Public Record Distance: 0.86 mi Estimated Value: \$132,399 Tax Assessed Value / Year: \$44,200 / 2022



5.663/0.13

Pool:

5783 Yorkshire Rd, Detroit, MI 48224 Property Type: Single Family

NEIL & DAWN MCLAUGHLIN Owner Name:

Mailing Address: 2250 PINEHURST AVE, CHESTERTON, IN 46304

Owner Status: Non-Owner Occupied

Occupancy: Occupied

APN: 21073343. Status: Sold

4/04/2022 Beds: Baths: 2 **Total Rooms:** Heating: FORCED AIR Date: SqFt: 1,790 Parking Type: Cooling: Amount: \$130,000

Nο DOM: Year Built / Eff: 1929 / 1929

Public Record Distance: 0.89 mi Estimated Value: \$114,049 Tax Assessed Value / Year: \$31,400 / 2022



Lot Size / Acres:

9901 Berkshire St, Detroit, MI 48224-2542 (Single Family Residential) APN: 21069276.

Baths: Last Sale Date: 4/14/2004 Beds: SqFt: Last Sale Price: 2,212 Year Built/Eff: 1928/1928 \$83,000

Lot Size/Acres: 4,356/0.1 Est. Value: \$44,159

Floor Covering:

Tax Assessed Value / Year: \$14,600 / 2022

5051 Bedford St, Detroit, MI 48224 Property Type: Single Family Owner Name: SHMIKO COOK Photo Not Mailing Address: 5025 BEDFORD ST, DETROIT, MI 48224 Available Owner Status: Owner Occupied Occupancy: Occupied APN: 21070960. Sold Status: Beds: Baths: 2 Total Rooms: Heating: Forced air unit Date: 10/25/2022 2,090 \$137,900 SqFt: Parking Type: Cooling: Amount: Lot Size / Acres: 4,792/0.11 Pool: No Floor Covering: Orig. List Date: Year Built / Eff: 1925 / 1925 DOM: **Public Record** Distance: 0.91 mi Estimated Value: \$22,894 Tax Assessed Value / Year: \$32,100 / 2022

5943 Lakeview St, Detroit, MI 48213 Property Type: Single Family Owner Name: Mailing Address: Owner Status: photo coming soon Occupancy: Occupied APN: 21052449. Status: Sold Baths: 1.5 **Total Rooms:** FORCED AIR 07/2022 Beds: Heating: Date: 1,994 \$45,000/est SqFt: Parking Type: Cooling: Amount: Lot Size / Acres: 3,920/0.09 Pool: Nο Floor Covering: Orig. List Date: 5/20/2022 Year Built / Eff: 1928 / 1928 DOM: 50

Estimated Value: \$76,873

6127 Grayton St, Detroit, MI 48224 Property Type: Single Family Owner Name: Mailing Address: Owner Status: photo coming soon Occupancy: Vacant APN: 21074156. Sold Status: Beds: Baths: 2 **Total Rooms:** Heating: Forced air unit Date: 01/2023 SqFt: 1,945 Parking Type: Cooling: Amount: \$140,140/est Orig. List Date: 5/13/2022 Lot Size / Acres: 5.663/0.13 Pool: Nο Floor Covering: Year Built / Eff: 1930 / 1930 DOM: 259 **MLS** Distance: 0.93 mi Estimated Value: \$141,328 Tax Assessed Value / Year: \$17,800 / 2022



MLS

Distance: 0.93 mi

9901 Berkshire St, Detroit, MI 48224-2542 (Single Family Residential) APN: 21069276.

Baths: Last Sale Date: 4/14/2004 Beds: SqFt: Last Sale Price: 2,212 Year Built/Eff: 1928/1928 \$83,000 Lot Size/Acres: 4,356/0.1 Est. Value: \$44,159



5974 Coplin St, Detroit, MI 48213

Property Type: Single Family

Owner Name:

KAMMYS MIDWEST HOLDINGS INC

Mailing Address: 25317 NORTHERN BLVD, LITTLE NECK, NY 11362

Owner Status: Non-Owner Occupied

Occupancy: Occupied

APN: 21051491.

Sold Status:

Beds: Baths: 2 Heating: FORCED AIR Date: 12/16/2022

1,811 SqFt:

Cooling:

Floor Covering:

\$59,000 Amount:

Year Built / Eff: 1928 / 1928

4,356/0.1

Orig. List Date:

Public Record

Lot Size / Acres:

Distance: 0.94 mi

Estimated Value: \$62,475

Tax Assessed Value / Year: \$14,200 / 2022

DOM:



16731 Chandler Park Dr, Detroit, MI 48224

Occupied

No

Property Type: Single Family

Owner Name:

Total Rooms:

Parking Type:

Pool:

Mailing Address:

Owner Status:

Total Rooms:

Occupancy:

APN: 21009361.

Pool:

Distance: 0.96 mi

Status: Date:

Sold

Beds:

Baths: 1.5

Heating:

Forced air unit

Ventilation

04/2022

33

Property Type: Single Family

SqFt:

MLS

1,959

Parking Type:

Cooling:

Floor Covering:

Amount:

\$92,110/est Orig. List Date: 3/03/2022

Lot Size / Acres: Year Built / Eff:

4.792/0.11 1936 / 1936

Estimated Value: \$96,563

DOM: Tax Assessed Value / Year: \$40,500 / 2022



5301 Kensington Ave, Detroit, MI 48224

MAKRAND GAUTAM Owner Name:

Nο

10 OAKLAND DR, GREENVILLE, SC 29607 Mailing Address:

Owner Status: Non-Owner Occupied

Occupancy: Vacant

APN: 21072974.

Status:

Sold

Beds:

Baths: 2 **Total Rooms:** Parking Type:

Distance: 0.97 mi

Pool:

Heating: **HOT WATER**

8/16/2022 Date:

SqFt: 2,341 Cooling:

1 WINDOW

Amount: \$185,000

Lot Size / Acres: 6.534/0.15 No Floor Covering: Orig. List Date:

DOM:

Year Built / Eff: **Public Record** 1929 / 1929

Estimated Value: \$185,046

Tax Assessed Value / Year: \$45,000 / 2022



9901 Berkshire St, Detroit, MI 48224-2542 (Single Family Residential)

APN: 21069276.

Beds: SqFt:

Baths:

Last Sale Date:

4/14/2004 \$83,000

Lot Size/Acres: 4,356/0.1

2,212

Year Built/Eff: 1928/1928 Last Sale Price:

\$44,159

Page:

Est. Value:

APN: 21069276. / County: Wayne

4812 Balfour Rd, Detroit, MI 48224 Property Type: Single Family Owner Name: SFR3-070 LLC Photo Not Mailing Address: 228 PARK AVE S #73833, NEW YORK, NY 10003 Available Owner Status: Owner Occupied Occupied Occupancy: APN: 21067684. Status: Sold Beds: Baths: 2 **Total Rooms:** Heating: FORCED AIR Date: 4/07/2022 SqFt: 2,446 Cooling: Amount: \$50,000 Parking Type: Lot Size / Acres: Floor Covering: 5,227/0.12 Pool: No Orig. List Date: Year Built / Eff: 1941 / 1941 DOM: **Public Record** Estimated Value: \$80,216 Tax Assessed Value / Year: \$30,500 / 2022 Distance: 0.99 mi



9901 Berkshire St, Detroit, MI 48224-2542 (Single Family Residential) APN: 21069276.

 Beds:
 Baths:
 2
 Last Sale Date:
 4/14/2004

 SqFt:
 2,212
 Year Built/Eff:
 1928/1928
 Last Sale Price:
 \$83,000

 Lot Size/Acres:
 4,356/0.1
 Est. Value:
 \$44,159

5731 Somerset Ave, Detroit, MI 48224











APN: 21067478.001



Updated: 2/15/2016

APN: 21081001.

Public Record

Distance: 0.46 mi

Estimated Value: \$85,186

Tax Assessed Value / Year: \$33,500 / 2022

9770 E Outer Dr, Detroit, MI 48213



Public Record Distance: 0.57 mi Estimated Value: \$59,710

Tax Assessed Value / Year: \$16,800 / 2022

5534 Somerset Ave, Detroit, MI 48224

















Updated: 11/17/2016



9901 Berkshire St, Detroit, MI 48224-2542 (Single Family Residential) APN: 21069276.

Beds:

SqFt:

Baths: Year Built/Eff: 1928/1928 Last Sale Date: Last Sale Price:

4/14/2004 \$83,000

Page:

Lot Size/Acres: 4,356/0.1

2,212

Est. Value:

\$44,159

Public Record Distance: 0.58 mi Estimated Value: \$69,247 Tax Assessed Value / Year: \$29,400 / 2022

3 5519 Balfour Rd, Detroit, MI 48224

















Updated: 11/30/2017

APN: 21072653.

Public Record Distance: 0.60 mi Estimated Value: \$163,088 Tax Assessed Value / Year: \$24,100 / 2022

5801 Whittier St, Detroit, MI 48224



Public Record Distance: 0.76 mi Estimated Value: \$57,235 Tax Assessed Value / Year: \$24,400 / 2022

6045 Kensington Ave, Detroit, MI 48224





Updated: 5/31/2017

APN: 21072932.



9901 Berkshire St, Detroit, MI 48224-2542 (Single Family Residential) APN: 21069276.

 Beds:
 Baths:
 2
 Last Sale Date:
 4/14/2004

 SqFt:
 2,212
 Year Built/Eff:
 1928/1928
 Last Sale Price:
 \$83,000

 Lot Size/Acres:
 4,356/0.1
 Est. Value:
 \$44,159

Public Record Distance: 0.76 mi Estimated Value: \$143,877 Tax Assessed Value / Year: \$44,500 / 2022

5117 Berkshire St, Detroit, MI 48224

APN: 21069336.

APN: 21071679.



MLS Distance: 0.78 mi Estimated Value: \$189,093 Tax Assessed Value / Year: \$17,300 / 2022

5307 Courville St, Detroit, MI 48224



Public Record Distance: 0.82 mi Estimated Value: \$155,461 Tax Assessed Value / Year: \$15,600 / 2022

5974 Coplin St, Detroit, MI 48213







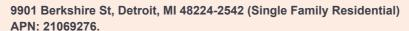


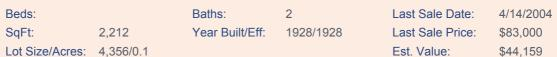




APN: 21051491.

Updated: 12/05/2017





APN: 21069276. / County: Wayne

Public Record Distance: 0.94 mi Estimated Value: \$62,475 Tax Assessed Value / Year: \$14,200 / 2022



9901 Berkshire St, Detroit, MI 48224-2542 (Single Family Residential) APN: 21069276.

Beds: Baths: Last Sale Date: 4/14/2004 2 SqFt: 2,212 Year Built/Eff: 1928/1928 Last Sale Price: \$83,000 Lot Size/Acres: 4,356/0.1 Est. Value: \$44,159